1 Glaciations on ophiolite terrain in the North Pindus mountains, Greece:

- 2 new geomorphological insights and preliminary ³⁶Cl exposure dating
- 3 Aris D. Leontaritis^{1*}, Kosmas Pavlopoulos², Shasta M. Marrero³, Adriano Ribolini⁴, Philip D.
- 4 Hughes⁵, Matteo Spagnolo⁶,
- 5 1. Department of Geography, Harokopio University of Athens, 17671, Athens Greece
- 6 2. Department of Geography and Planning, Sorbonne University Abu Dhabi, 38044, A.D. UAE
- 7 3. School of Earth and Environmental Sciences, Cardiff University, Main Building, Cardiff, CF10 3AT, UK
- 8 4. Department of Earth Sciences, University of Pisa, 56126, Pisa, Italy
- 9 5. Department of Geography, School of Environment, Education and Development, The University of
- 10 Manchester, Manchester, M13 9PL, England, UK
- 11 6. School of Geosciences, University of Aberdeen, AB24 3UF, Aberdeen, UK
- 12 *Correspondence (aris.leontaritis@gmail.com)
- 13 Abstract

14 A glacial geomorphological analysis of three valleys on Mt Mavrovouni (North Pindus Mountains, Greece) is presented alongside a pilot study using cosmogenic ³⁶Cl to obtain 15 16 surface exposure ages from iron-rich ophiolite glacial and periglacial boulders. At least 17 three distinct morphostratigraphic units of glacial (moraines) and periglacial (relict pronival 18 ramparts) origin have been identified. Four ${}^{36}Cl$ surface exposure ages were obtained from 19 the stratigraphically youngest glacial and periglacial deposits. Although this limited dataset 20 with relatively large uncertainties cannot support a robust geochronology, the ages are consistent with the ³⁶Cl-based chronologies of limestone-derived moraines on Mt Tymphi 21 22 (NW Greece) and Mt Chelmos (S Greece), confirming that the last glaciers on this massif 23 formed during the Last Glacial Maximum as also indicated by other studies in the Pindus 24 mountains. At the same time it provides confidence in the suitability of ³⁶Cl dating for ironrich samples, such as ophiolites, using an updated ³⁶Cl model that incorporates improved 25 production rates for iron spallation. The presented preliminary chronology of moraines and 26

27 pronival ramparts is based on those ages as well as on local and regional 28 morphostratigraphic correlations. The stabilisation of the most extensive Late Pleistocene 29 glaciers took place during the Last Glacial Maximum, at 27.0 ± 6.5 ka whereas the presence 30 of pronival ramparts dated at 20.2 ± 4.8 ka suggests persisting cold and arid conditions. 31 Older, still undated glacial deposits exist lower in the valleys which can be attributed to the 32 Middle Pleistocene major glaciation phases (MIS 12 / MIS 6), based on their relative 33 morphostratigraphic position within the glacial sedimentary sequence.

Key words: glacial geomorphology; Greece; ophiolites; cosmogenic ³⁶Cl exposure age
 dating, Last Glacial Maximum

36 1 Introduction

The former extents of mid-latitude mountain glaciers represent a sensitive record of past changes in climate as their relatively small size means that they rapidly change volume in response to mass balance changes caused by regional or local climatic changes (Bahr et al., 1998; Oerlemans, 2005; Woodward, 2009; Vogiatzakis, 2012). Mapping and dating of past ice margins, documented by glacial sediments and landforms, not only provides insights into past climate change but also provides valuable information for understanding landscape evolution (Owen et al., 2002; Svendsen et al., 2004).

In order to compare palaeoglaciers in different geographical settings, a useful tool is the Equilibrium Line Altitude (ELA), i.e. the elevation of a glacier where annual accumulation and ablation are equal, which is governed by air temperature and precipitation (Ohmura and Boettcher, 2018). Moreover, as temperatures at a regional level may practically depend on elevation rather than latitude (e.g. Greece, central Italy; Katsoulakos and Kaliampakos, 2014; Papada and Kaliampakos, 2016), ELAs in this case can be considered to be mainly governed by precipitation and therefore constitute a direct precipitation proxy. 51 Evidence of former glaciation is abundant throughout the mountains of Greece (e.g. 52 Niculescu, 1915; Mistardis, 1935; Hughes et al., 2006a, 2006b; Styllas, 2018; Leontaritis et 53 al., 2020 and references therein). The Pindus Mountains in north-western Greece is 54 historically a key-region for the study of the glacial history of the Balkans and the 55 Mediterranean (Woodward and Hughes, 2011). The first pioneer geographical studies 56 reporting glacial features took place early in the 20th century (Niculescu, 1915; Bourcart, 57 1922; Louis, 1926; Sestini, 1933; Mistardis, 1935) whereas systematic geomorphological mapping was initiated decades later (Palmentola et al., 1990; Boenzi et al., 1992). Hughes et 58 59 al. (2006a) used U-series dating on the most extensive moraines on Mt Tymphi to show that 60 the most intense glacial phases correspond to MIS 6 (Vlasian Stage: ca. 190-130 ka) and further back to MIS 12 (Skamnellian Stage: ca. 480-430 ka) during the Middle Pleistocene. 61 62 The stratigraphically younger Late Pleistocene moraines on Mt Tymphi were only recently 63 dated to the Last Glacial Maximum (LGM: 27.5-23.3 ka; Hughes and Gibbard, 2015) with ³⁶Cl surface exposure dating on limestones (Allard et al., 2020). Surface exposure ages from 64 Mt Chelmos in southern Greece (³⁶Cl ages from limestones ; Figure 1) indicate that this 65 glacial phase is likely to correspond to an interval c. 5-10 ka prior to the global LGM (Pope et 66 al., 2017). Today, the Late-glacial (17.5-11.7 ka) features of the region remain largely 67 neglected because their presence is limited to the ophiolitic Mt Smolikas (Leontaritis et al., 68 69 2020; Figure 1), with its peculiar lithology preventing the dating of its moraines with absolute 70 dating methods (Woodward and Hughes, 2011). Thus, the response of glaciers in the Pindus 71 Mountains to the cold events of this interval remains poorly elucidated. A lingering question 72 is if this evidence supports a local (intra-Pindus) and regional (across Greece) chronological 73 and morphostratigraphic framework to describe Quaternary glaciations or if local topographic 74 and climatic factors dominated glacial growth during specific glacial phases like for example 75 Holocene glaciations in Montenegro (Hughes, 2007; 2010a).

76 Terrestrial cosmogenic nuclides have been used to date glacial landforms all over the 77 world (e.g. Gosse et al., 1995; Finkel et al., 2003; Balco and Schafer, 2006; D'Arcy et al., 2019; 78 Anjar et al., 2021), but the ophiolitic lithology in the Pindus restricts possible nuclides to only ³He and ³⁶Cl (Leontaritis, 2021), so ³⁶Cl was chosen due to the ability to handle any possible 79 80 variability in the lithology (e.g. lack of sufficient olivines; see Ivy-Ochs and Kober, 2008). Although ³⁶Cl exposure dating has been successfully applied on serpentinized harzburgites to 81 82 date glacial deposits (see Sarikaya et al., 2008), it has not yet been fully characterised. This is the only option for carbonate rocks as well and so has been used to date the above-mentioned 83 84 moraines in the limestone massifs of Mt Tymphi (Allard et al., 2020) and Mt Chelmos (Pope 85 et al., 2007). However, carbonate rocks are also more susceptible than others to the effects of surface erosion, so this potentially increases the uncertainty associated with those ages 86 87 (Allard et al., 2020, Sarikaya et al., 2020).

88 The aim of this paper is to establish a preliminary chronology of the glacial deposits on Mt Mavrovouni in the Pindus Mountains based on a detailed glacial geomorphological study 89 90 and the preliminary timing constraint of its ophiolite-dominated glacial deposits through a pilot study using cosmogenic ³⁶Cl surface exposure dating. The main objective is to confirm 91 92 that the formation of the stratigraphically youngest glacial deposits in this massif falls within 93 the LGM as suggested by morphostratigraphic correlations of moraines within the Pindus 94 mountains (Mt Tymphi, Mt Smolikas and Mt Mavrovouni; Leontaritis, 2021; Figure 1). 95 Thus, in this pilot study, sampling was limited to these sediments, initially correlated with 96 Late Pleistocene glacial activity. The small number of ages allows only for a preliminary 97 timing constraint of the respective cold events on Mt Mavrovouni and additional data will 98 still be needed to establish a tighter and more reliable chronology. However, the presented 99 chronology is sufficient to confirm the viability of cosmogenic ³⁶Cl surface exposure dating 100 using new production rates for Fe spallation on iron-rich ophiolites. Given the fact that some

101 of the highest peaks of the Pindus and the wider Balkans are formed in this lithology, it sets102 the agenda for future research on similar glaciated terrains.

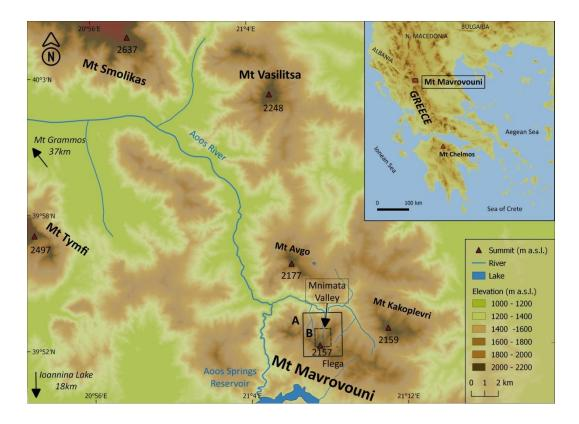
103 **2 Regional Setting**

104 Mt Mavrovouni is located in the north Pindus Mountains in NW Greece (Figure 1), only 105 20km to the east/southeast of Mt Tymphi (2497m a.s.l.) and 30km to the southeast of Mt 106 Smolikas (2637m a.s.l.). Its highest peak (Flega) reaches an altitude of 2157m a.s.l.; 107 considerably lower than the neighbouring mountains. Mt Mavrovouni, alongside, Mt 108 Smolikas and Mt Vasilitsa (2248 m a.s.l.) belongs to the Northern Pindus ophiolitic complex, 109 part of a nappe which is tectonically overthrust onto the Eocene flysch of the Pindus Zone (Dupuy et al. 1984). In particular, Mt Mavrovouni belongs to the Dramala Complex subunit 110 111 which represents oceanic mantle and part of its crustal sequence (Pelletier et al., 2008). It 112 primarily consists of slightly to highly serpentinized harzburgites of Mid-Jurassic age while subordinate lithologies include dunite, pyroxenite and a range of ultramafic cumulate rocks 113 (Jones and Robertson, 1991; Robertson, 2002; Pelletier et al., 2008). Mesozoic limestones 114 115 and Palaeozoic crystalline schists are also present locally, at the overthrust nappe of the 116 ophiolitic complex (IGME, 1959).

117 In common with its ophiolitic neighbours, Mt Mavrovouni presents a less complex physiography compared with the limestone dominated Mt Tymphi, as it is a generally 118 rounded mountain with many steep V-shaped valleys and only a few and relatively short 119 cliffs. Evidence of glaciation is present on its northern slopes. The glacial sedimentary 120 121 morphosequence (i.e. the spatial distribution of moraines along a valley indicating phases of 122 glacial advance/standstill) is fragmented with the exception of the U-shaped Mnimata valley 123 (Figure 2). Focus was given on constraining the timing of processes that formed the highest 124 and therefore stratigraphically youngest glacial/periglacial deposits in the Mnimata valley,

which, according to evidence elsewhere in Greece, are expected to be Late Pleistocene in age(Leontaritis et al., 2020 and references therein).

127 No glaciers, permafrost or permanent snow fields are present today. Snow cover on the 128 northern slopes above 1800m a.s.l. lasts from early December to late May. Direct 129 climatological data are available from four high-altitude local stations at distances <20km 130 (Vovousa - 1000m a.s.l., Greveniti - 976m a.s.l., Elatochori - 1014m a.s.l. and Metsovo -131 1160m a.s.l.; precipitation data from Fotiadi et al., 1999; temperature data from Gouvas and Sakellariou, 2011; reference period >20yr).. Extrapolating temperature data to a 132 133 representative altitude of 2000m a.s.l. with a lapse rate of 0.6°C per 100m of altitude 134 (Leontaritis, 2021) estimated the mean annual and monthly (July, January) temperatures at 4.5°C, 13.8°C and -3.0°C respectively. Precipitation data were extrapolated using a 135 136 precipitation gradient of 55 mm per 100 m altitude for this area (Hughes, 2004) and the mean 137 annual precipitation at 2000m a.s.l. is expected to exceed 2000mm (Leontaritis, 2021) 138 confirming earlier suggestions by Furlan (1977).



- 140 Figure 1. Map of the study area on Mt Mavrovouni and location of the massif in the southern tip of the
- 141 Balkan Peninsula (up-right inset map). Detailed glacial geomorphological maps of the areas denoted
 - by boxes A and B are given in Figure 4 and Figure 6, respectively.




Figure 2. The Mnimata U-Shaped valley and the glacial/periglacial sedimentary sequence. Sample
locations on terminal moraine (dashed blue line) and pronival rampart ridges (dashed black lines) are
denoted. Photo looking north from the Flega Peak at 2157 m a.s.l. (Photo: August 2016).

147 **3 Methods**

142

148 **3.1 Geomorphological mapping**

Geomorphological mapping was conducted following the principles of the idealised approach proposed by Chandler et al. (2018) for glacial geomorphological mapping in alpine environment which involves remotely-sensed data and field mapping. Accordingly, reconnaissance analysis was performed on available topographic maps (e.g. Anavasi, 2016; Open Street Maps), the regional 1:50,000 Geological Sheets of the Greek Institute for Geological and Mineral Exploration (IGME, 1959), and high-resolution satellite imagery 155 (Google Earth, Bing Maps). The Digital Elevation Model was provided by the National 156 Cadastre at a spatial resolution of 5m. In the field, the reconnaissance sketch-map was refined 157 and glacial, glaciofluvial and periglacial landforms and sediment deposits were mapped and 158 recorded using a commercial GPS/Glonass device (Garmin 64s) over three fieldtrips in the 159 summers of 2016, 2017 and 2018. Additionally, UAV-captured (Unoccupied Aerial Vehicle) 160 aerial photos and videos were taken from the upper Mnimata valley. The digital mapping and 161 the creation of the glacial geomorphological maps were conducted in the open source QGIS 162 environment.

163 **3.2** Morphostratigraphic classification of glacial and periglacial features

164 In this paper, we used morphostratigraphic classification of the different glacial and periglacial features following the principles in Hughes (2010b). Relict pronival ramparts 165 166 (periglacial or transitional units) were distinguished from moraines using multiple identification criteria (see Hedding and Sumner, 2013; Matthews et al., 2017 and references 167 168 therein). Units were separated by morphostratigraphic criteria such as relative stratigraphic position, elevation, sediments composition (e.g. clasts size and shape, presence of fines), 169 170 evidence of exhumation and soil development. Local (i.e. within the same massif) and 171 regional (e.g. within NW Greece) morphostratigraphic correlations allowed the utilization of 172 spatial relationships between individual glacial/periglacial landforms in order to extrapolate existing chronologies of the Pleistocene glacial sequence. Due to the limited availability of 173 174 dateable sites or material this approach has been successfully applied in glacial 175 geomorphology worldwide, underlying many glacier reconstructions (e.g. Lowe and Walker, 176 1997; Chadwick et al., 1997; Richards et al., 2000; Benn and Ballantyne, 2005; Lukas, 2006).

177 **3.3** Cosmogenic ³⁶Cl surface exposure dating

The ophiolitic lithology of the Northern Pindus Mountains (Mt Mavrovouni, MtSmolikas, Mt Vasilitsa and Mt Grammos; Figure 1) has so far prevented the age control of

180 glacial deposits with absolute dating methods (Hughes et al., 2006a; Woodward and Hughes, 181 2011). In particular, widely used techniques for dating glacial deposits such as cosmogenic ¹⁰Be or ²⁶Al surface exposure dating, luminescence and U-series are unsuitable for such 182 183 lithologies due to the complete lack of quartz, feldspar or secondary calcites (Fuchs and Owen, 2008; Ivy-Ochs and Kober, 2008). In theory, cosmogenic ³⁶Cl surface exposure dating 184 185 can be used for any rock type under most conditions (Ivy-Ochs and Kober, 2008) and it has 186 successfully been applied to date glacial deposits on ophiolites and specifically on 187 serpentinized harzburgites on Mt Sandiras, SW Turkey (Sarikaya et al., 2008). In such 188 lithologies, the relatively high concentrations of iron (Fe) and native Cl means that the main production of cosmogenic ³⁶Cl is expected from neutron capture by ³⁵Cl and spallation 189 190 reactions in Fe (Gosse and Phillips, 2001; Marrero et al., 2016a). Because spallation from Fe 191 usually comprises <2% of total production in most rocks (Marrero et al., 2016a), production from this pathway was not explicitly calibrated in earlier large-scale ³⁶Cl calibration efforts 192 193 (Phillips et al., 2001; Swanson and Caffee, 2001; Schimmelpfennig et al., 2011; Marrero et 194 al., 2016a), leading to a potential for larger uncertainties in high-Fe samples (Gosse and 195 Phillips, 2001; Asimov and Ivy-Ochs, 2009; Marrero et al., 2016a; Moore and Granger, 196 2019). This study incorporates new Fe-spallation production rates from Moore and Granger (2019) in order to reduce uncertainty on high-Fe sample ages (Anjar et al., 2021). 197

198

3.3.1 Sample collection and characterization

The sampling strategy for ³⁶Cl cosmogenic nuclide dating was influenced by the objective of this study which was to confirm that the last glaciation on Mt Mavrovouni formed during the last glacial cycle as well as by the limited resources available for ³⁶Cl analyses. Therefore, this study focused from a geochronological point of view on the stratigraphically youngest glacial/periglacial deposits on Mt Mavrovouni according to the geomorphological analysis. More specifically, sampling was aimed at the sequence of glacial/periglacial deposits in the 205 upper Mnimata valley (Figure 2). Four samples were collected following the principles in 206 Gosse and Phillips (2001). Two samples (FLE-1 and FLE -2) were collected from the ridge of 207 a terminal moraine at the lowermost part of this sequence whereas two more samples were 208 collected from the ridges of two relict ramparts immediately below the cirque walls (FLE-4 209 and FLE-5). The approach to date the stratigraphically youngest and oldest deposits in this 210 sequence was followed in an effort to best exploit the small number of available analyses in 211 order to constrain the timing of this cold stage.

All sampled boulders are of ophiolitic lithology. Samples were obtained with the use of a hammer and chisel from the upper 2-3cm of a flat rock surface as far away as possible from the boulder's edges to minimise edge effects (Gosse and Phillips, 2001; Masarik and Wieler, 2003; Darvill, 2013). Topographic shielding for the four samples was determined with the use of an open-access DEM-based GIS toolbox dedicated to the calculation of cosmic radiation topographic shielding for discrete sample points on the available 5m-resolution DEM (Li, 2018; available online at https://web.utk.edu/~yli32/programs.html).

219 The highly-serpentinized ophiolitic rocks show very limited signs of weathering implying 220 very low surface erosion rates as also indicated by ice-polished bedrock with well-preserved 221 striations below the lower Flega tarn (Figure 3). A surface erosion correction factor for the 222 calculation of the final ages was thus not considered. Also, information about contemporary 223 and Late Pleistocene snow cover is not available so this was not considered. Styllas et al. 224 (2018) showed that on Mt Olympus even when quite a significant snow correction factor was 225 considered (0.94), the resulting deviations on calculated Late-glacial exposure ages were in 226 the scale of a few hundred years. Taking into consideration the calculated age uncertainties, 227 such deviations are practically negligible and the calculated (non-corrected and thus 228 minimum) ages can be associated to the age of moraine deposition. The location and 229 characteristics of the collected samples are summarised in Table 1.



Figure 3. Ice-polished bedrock with well-preserved striations below the lower Flega tarn is indicative of very low surface erosion rates. This outcrop of ice-polished bedrock was exposed after the glacier's retreat and as indicated by field evidence the preservation of the striations should not be attributed to soil cover protection: soil in this upper part of the massif has been developed mostly on depressions whereas rocky exertions generally lack any soil cover (Photo August 2016).

2	3	7

Table 1. Location and characteristics of collected ³⁶*Cl samples.*

Sample ID	Latitude (N°)	Longitude (E°)	Elevation (m a.s.l.)	Sample thickness (cm)	Sample Density (g cm ⁻³)	Topographic Shielding Factor (-)
FLE-1	39.8737	21.1204	2017	2.0	2.7	0.978
FLE-2	39.8735	21.1205	2017	2.5	2.7	0.985
FLE-4	39.8725	21.1190	2038	3.0	2.7	0.978

FLE-5	39.8749	21.1193	1978	3.0	2.7	0.989
-------	---------	---------	------	-----	-----	-------

238

3.3.2 Samples preparation AMS measurements

239 Rock samples were crushed and sieved at the National Technical University of Athens. 240 Subsequently, the 250-500 µm fraction underwent chemical processing and measurement at 241 the Purdue Rare Isotope Measurement Laboratory (PRIMElab) at Purdue University. Samples were leached in 5% dilute nitric acid (HNO₃) several times, had ~1 mg of chlorine 242 243 carrier added (Table 2), dissolved with concentrated hydrofluoric (HF) and nitric acids, heated in a 60°C water bath, then fluoride by-products were removed by centrifugation. Silver 244 245 chloride (AgCl) was precipitated from samples, then it was purified using barium nitrate [Ba(NO₃)₂] and anion columns before being dried and pressed into cathodes. 246

247 *Table 2. AMS analytical data for ³⁶Cl samples. Standard Deviation given in parentheses. *Carrier:*

248 ³⁵Cl/³⁷Cl ratio 273. Total Cl content was determined using standard isotope dilution calculations

249

(Desilets e	et al.,	2006).
-------------	---------	--------

Sample ID	Mass (g)	Carrier* added (mg Cl)	³⁶ Cl/Cl ratio (x10 ⁻¹⁵)	³⁵ Cl/ ³⁷ Cl stable ratio	Cl content (ppm)	Measured ³⁶ Cl (atoms \cdot g ⁻¹)
FLE-1	30.242	1.0805	108.5 (4.2)	5.48 (0.03)	58.89 (0.76)	177,500 (7,100)
FLE-2	30.188	1.0864	186.7 (5.8)	5.51 (0.06)	58.57 (1.62)	307,700 (10,900)
FLE-4	30.213	1.0841	161.7 (5.1)	3.90 (0.03)	188.59 (6.67)	622,800 (27,000)
FLE-5	30.221	1.0676	368.0 (8.4)	8.50 (0.02)	23.43 (0.22)	386,200 (8,900)

The ³⁶Cl to total stable chlorine ratio (³⁶Cl/Cl) and the stable ³⁵Cl/³⁷Cl ratio were measured by Accelerator Mass Spectrometry (AMS) on the 8 MV tandem accelerator at PRIME Lab, normalising ³⁶Cl/Cl measurements to NIST reference material SRM 4943 standards (Sharma et al., 1990). The AMS data for the samples alongside the calculated total Cl content and ³⁶Cl concentration for each sample are summarised in Table 2.

255 **3.3.3** Cosmogenic ³⁶Cl exposure age calculations

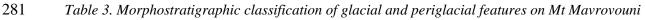
The exposure ages of the samples were calculated using the CRONUScalc ³⁶Cl Exposure 256 257 Age Calculator v2.2 (original code available in Bitbucket repository: v2.2, https://bitbucket.org/cronusearth/cronus-calc/; Marrero et al., 2016b). The time-dependent 258 259 and nuclide-dependent Lifton-Sato-Dunai scaling (LSDn) scaling framework (Lifton et al., 2014) was selected, due to its fit to calibration data (Phillips et al., 2016). This model is based 260 261 on equations from a nuclear physics model and incorporates dipole and non-dipole magnetic 262 field fluctuations and solar modulation and includes nuclide-specific scaling factors (Lifton et al., 2014; Marrero et al., 2016b). Production rates used in the calculator are from Marrero et 263 al. (2016a; 2021), with newly incorporated ³⁶Clproduction rates from iron spallation from 264 265 Moore and Granger (2019), as described in Anjar et al. (2021).

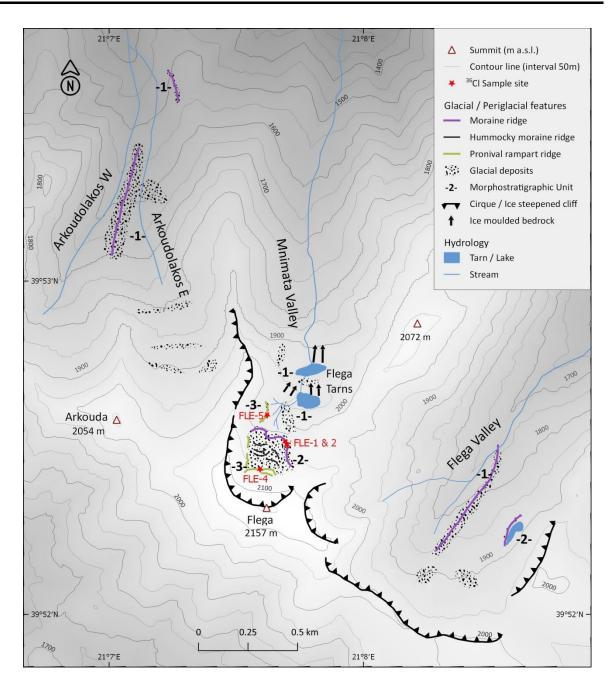
266 **4 Results**

267 4.1 Glacial and periglacial evidence

Detailed mapping was conducted in three north-oriented glacial valleys on Mt 268 269 Mavrovouni (Figure 4). All valleys extend between the main NW-SE watershed at c. 2100m 270 a.s.l. and c. 1300-1200m a.s.l where they converge to a main valley. No trace of glaciation 271 was identified on the southern slopes. The glacial and periglacial features identified in the 272 three valleys were morphostratigraphically classified upon elevation, relative stratigraphic 273 position, and degree of degradation (e.g. moraine dismantling) into three distinct units which 274 are summarised in Table 3. Unit 1 consists of the stratigraphically older glacial features at 275 relatively low elevations within the valleys characterised by exhumed and relatively eroded moraines. Unit 2 represents a group of well-preserved moraines with distinct depositional 276 limits which are limited to higher elevations within the cirques. On the contrary, Unit 3 277 278 deposits have been classified as a group of periglacial features (relict rampart ridges) due to 279 their proximity to the circue walls, shape and composition (domination of large angular 280 boulders and lack of fines).

Valley	Unit 1	Unit 2	Unit 3
Flega	Lateral Moraine 1740 - 1840m a.s.l.	Scattered glacial boulders Moraine damming a lake 1880-1920m a.s.l.	-
Mnimata	Ice-polished bedrock / Glacial boulders/ Tarns 1900 – 1950m a.s.l.	Terminal and hummocky moraines 2000 – 2040m a.s.l.	Pronival Ramparts 1980 - 2050m a.s.l.
Arkoudolakos (Bear)	Lateral Moraines 1500 – 1660m a.s.l. 1470 – 1510m a.s.l.	Scattered erratic boulders and till with indistinct depositional limits 1800 – 1900m a.s.l.	-






284 *Figure 4. Glacial geomorphological map of the study area on Mt Mavrovouni (Panel A in Figure 1).*

285

4.1.1 Mnimata (Flega Tarns) Valley

The Mnimata glacial valley extends below the summit of Mt Mavrovouni (Flega Peak at 286 2157m a.s.l.) with a north orientation (Figure 4). It is typically U-shaped and headed by an 287 288 ice-steepened, and well-developed cirque (Figure 5a). A detailed glacial geomorphological 289 map of the valley is shown in Figure 6 whereas an aerial video captured with an UAV can be seen here. The upper valley is characterised by a clearly shaped and well-preserved 290 291 glacial/periglacial sequence of deposits between 2050 and 2000m a.s.l., which is a focal point 292 of this research (Figure 5). The lower limit of the sequence is defined by a well-shaped terminal moraine (Unit 2 in Table 3). Two samples for ³⁶Cl surface exposure dating were 293 294 taken from the moraine crest at 2017m a.sl. (FLE-1 and FLE-2 in Figure 5a, Figure 6). The 295 middle part of the sequence is characterised by hummocky moraine with scattered 296 subrounded glacial boulders that formed upon glacial retreat. These deposits have likely 297 undergone further permafrost-related creep, though without any typical rock glacier features 298 as ridges or lobes.

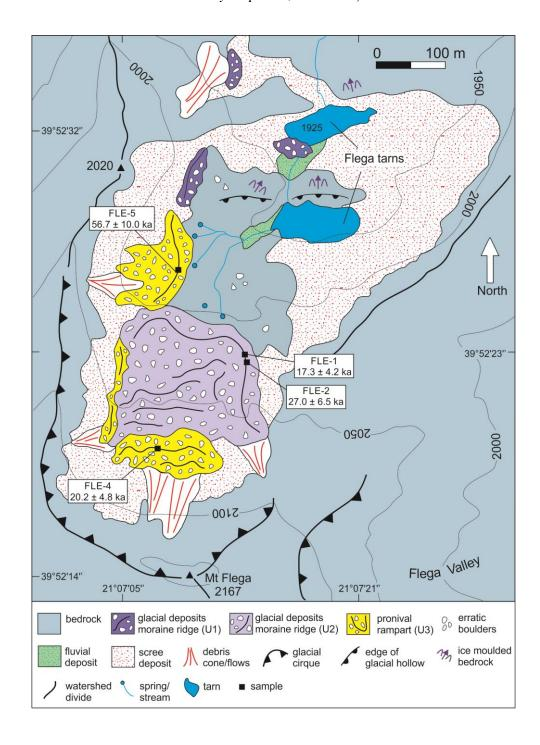
299 Higher in the valley, there is a sharp and continuous boulder ridge with minimum soil 300 development and mainly composed of large angular boulders that have been deposited at the 301 centre of the cirque-floor. These boulders are considerably different in shape compared to the 302 glacially worked and therefore subrounded boulders found lower in the main sedimentary 303 unit (Unit 2 in Table 3) whereas soil development is minimal compared to the Unit 2 304 moraines. For these reasons, these deposits are ascribed to a distinct younger stratigraphic 305 unit (Unit 3 in Table 3, Figure 4 and Figure 6). A sample was taken from a well-stabilised 306 boulder on the crest of these deposits at 2038m a.s.l. (FLE-4 in Figure 5b, Figure 6). Two 307 minor crests of similar deposits are nested in the eastern part of the main ridge (Figure 5b). 308 The main ridge along with the two minor crests of the angular deposits are interpreted as 309 pronival ramparts that formed after the formation of the main sedimentary unit (Unit 2 in 310 Table 3,) during persisting cold conditions that were too arid for the development of a glacier 311 but sufficiently humid for the formation of a permanent snow (nevé) field. Local topography 312 and shading from the cirque-walls must have favoured the formation of this nevé field. 313 Further up-valley, no boulders or clasts can be found on the grassy scree-covered slope, 314 supporting the hypothesis of the formation of a pronival rampart during prevailing cold 315 conditions with increased debris supply due to freeze-thaw weathering of the cirque walls.



317

- Figure 5. The upper Mnimata valley and the glacial/periglacial sequence along with sample locations for ³⁶Cl dating: a) (Top): Looking up valley. Notice the Unit 2 terminal moraine delimiting this set of deposits in the foreground and the well-developed cirque; b) (Bottom): Looking down valley. Unit 3 pronival deposits can be seen in the foreground along with the denoted sample location. In the background there are the Flega tarns sitting in ice-scoured hollows on the impermeable bedrock. Yellow star and arrow denote shooting location and orientation of Figure 7b. (Aerial Photos: George
- 324

Panayiotopoulos, June 2019)



326 *Figure 6. Detailed glacial geomorphological map of the Mnimata Valley. This is panel B in Figure 1.* 327 The middle part of the valley, extending between 2000m a.s.l. and the treeline at 1850m 328 a.s.l. is characterised by two tarns known as the Flega lakes and is dotted with erratic 329 boulders (Figure 6, Figure 7a). Along the western flank of the valley, detrital ridges at the 330 base of the slope were observed. The landform (evident crest slight sinuous or with an 331 upvalley facing concavity) and the deposit characteristics are pretty similar to those of the 332 pronival rampart sampled in the upper part of the valley. Therefore, these ridges have been ascribed to the same morphostratigraphic unit (Unit 3 in Table 3, Figure 4 and Figure 6). A 333 single sample for ³⁶Cl dating has been taken from one of the crests of these deposits at 1980 334 335 m a.s.l. (FLE-5 in Figure 5b and Figure 7b). Behind the crest there is angular debris that was 336 most probably deposited after the disappearance of the nevé field according to mass wasting 337 phenomena.





339 340

Figure 7. a) (Top): Glacially transported and sub-rounded boulders between the two tarns;
b) (Bottom): The Mnimata Unit 3 pronival rampart deposits at the W flank of the valley. Photo
location shown in Figure 5b. Sample FLE-5 location is also denoted. Notice the streams nourishing
the upper Flega tarn that spring below the deposits and onto the ice-scoured exposed impermeable
bedrock that also hosts the two tarns (Photos August 2016).

345 The two lakes are glacial in origin (Unit 1 in Table 3) but are not moraine-dammed as 346 initially expected from the analysis of satellite imagery. In fact, they sit on ice scoured 347 hollows on bedrock (Figure 7a). There are at least five springs just above the upper tarn 348 where the aquifer meets the exposed impermeable bedrock (Figure 6, Figure 7b) and these 349 springs nourish the two tarns. Between the tarns there are scattered glacial boulders (Figure 7a) whereas a pair of lateral moraines has been preserved on the western flank of the valley 350 351 between 1900 and 2050m a.s.l. indicating the presence of a significantly larger palaeoglacier 352 compared to the palaeoglacier corresponding to morphostratigraphic Unit 2(Figure 6). Ice-353 scoured and polished bedrock has been identified just below the lower tarn at 1900m a.s.l. 354 that still bears clear striations in the direction of the paleaoglacier ice-flow on its surface 355 (Figure 3), indicative of low postglacial erosion rates of the rock surface (Gosse and Philips, 2001). It should be noted that these features do not represent the lowermost depositional 356

357 limits of Unit 1 in this valley but rather mark the lower limit of valley accessibility and thus 358 of the conducted fieldwork. Therefore, the correlation with the lowermost glacial deposits in 359 the Flega and Arkoudolakos valleys (see Table 3) has been based on their relative 360 stratigraphic position, palaeoglacier size and erosion extent of the recorded sediments.

4.1.2 Flega Valley

362 The Flega glacial valley has a N-NE orientation. Along its main axis runs the homonymous Flega stream which has caused deep cut-off erosion creating a steep, V-shaped 363 364 bank-riverbed profile. The head of the valley is ice steepened, forming a wide and quite welldeveloped cirque. The edges of this cirque stand between 1950 and 2050m a.s.l. Glacial 365 366 evidence in the upper valley is limited to scattered sub-rounded glacial boulders with quite indistinct depositional limits. However, a small moraine damming a swamp/seasonal lake 367 (Figure 8) is present at an altitude of 1880m a.s.l. on the eastern flank of the valley. It has 368 369 been correlated with Unit 2 deposits in the Mnimata valley on grounds of altitude and 370 superficial form and has therefore been ascribed to morphostratigraphic Unit 2 (Table 3, 371 Figure 4).





Figure 8. a) (Top): The Flega Unit 2 moraine which dams a seasonal lake/swamp on the
eastern part of the upper Flega valley; b) (Bottom): Glacially transported boulder
outstanding on the glacial deposits damming the seasonal lake/swamp at the upper Flega
valley. Notice the cracks in the boulder that upon further glacial working or freeze-thaw
processes could have comminuted this 1.5m in diameter boulder into smaller clasts. (Photo:
July 2018)



380 381

Figure 9. The inner flank of the Flega Unit 1 moraine (Photo: July 2018).



Figure 10. The Flega Unit 1 moraine; a) (top left): unsorted clast-supported deposits with a fine
gravel matrix and sandy to silty material at the lowermost part of the exposure; b) (top right):
subrounded clasts of variable size, from a diameter of 25cm to centimetric gravel; c (bottom): larger

385 subrounded and striated glacial boulders along the moraine crest (Photo: July 2018).

386 In the lower part of the valley (below 1900m a.s.l.), a continuous lateral moraine 387 extending from 1740 to 1840m a.s.l. in altitude and 600m in length has been classified into 388 Unit 1 on the grounds of former glacial extent, signs of exhumation and relative stratigraphic 389 position (Table 3, Figure 4, Figure 9, Figure 10). The moraine converges to the modern river 390 channel, possibly indicating the position of the former glacier's snout, although the terminal 391 frontal moraine must have been eroded from run-off water. This moraine has most probably 392 been formed by a glacier originating from the central-western part of the NE Flega main 393 cirque and the NE Flega sub-cirque, although an origin from the western section of the cirque 394 cannot be excluded.

395 These ophiolite-dominated glacial sediments appear to be clast-supported, with 396 prevalently ophiolitic clasts partly cemented by a scarce sandy to silty matrix (Figure 10a and 397 b). The clasts are striated and subrounded. Larger boulders do not exceed 1.5m in diameter 398 and are mostly evident along the moraine crest (Figure 10c). Contrary to moraines of 399 granite/gneiss or limestone lithologies, no large blocks (>5m in diameter) are present in this 400 ophiolite-dominated sedimentary unit due to the cracks and joints caused by structural 401 deformation of the parent bedrock (e.g. Figure 8). These characteristics are consistent with 402 Middle Pleistocene glacial deposits of ophiolitic lithology from Mt Smolikas (Hughes et al., 403 2006c) and Mt Vasilitsa (Hughes, 2004) (Figure 1).

404

4.1.3 Arkoudolakos valley

The upper part of the Arkoudolakos glacial valley includes two converging valleys (Figure 4). The western branch has a NE orientation and is quite steep and inaccessible, thus it was excluded from field work. The N-oriented eastern branch is a U-shaped and wide valley but its head is smooth and does not bear typical glacial geomorphological features like a cirque or ice-steepened headwalls. However, scattered glacial boulders and remnants of sub-glacial till are evident throughout this valley branch (Figure 4). Similarly to the Flega 411 valley, the depositional limits are indistinct and, although these deposits could be correlated 412 on terms of altitude with morphostratigraphic Unit 2 deposits from the two adjacent valleys, 413 they could also very well be synchronous to the older and more extensive deposits lower in 414 the valley that belong to morphostratigraphic Unit 1 (Figure 4).

415 The lower Arkoudolakos valley (part below the converging point of the two upper 416 branches) has a N orientation (Figure 4), is densely forested and along its central axis has 417 undergone V-shaped erosion by run-off water, which is typical for ophiolites (Hughes et al., 418 2006d). Two moraines have been identified in the lower part of the main valley forming the 419 Bear Unit 1 moraines (Table 3). The first is a clear and well-shaped lateral moraine that 420 extends right from the point where the two upper branches of the valley converge at 1660 m. 421 a.s.l. and down to 1500m a.s.l. (Figure 4) where it has been washed away by the river that 422 runs along the valley (Figure 11). Its total length is about 800 m. The second moraine is 423 poorly preserved, extends from 1510 to 1470m a.s.l., and is 300m long. Both moraines are 424 covered by dense beech forests and thus are unrecognisable from satellite imagery. No 425 exposure of the moraines were discovered. The Bear Unit 1 moraines are correlated with the 426 Flega Unit 1 moraine in the Flega valley on terms of altitude, stratigraphic position and signs 427 of erosion (Figure 4)





Figure 11. The Bear Unit 1 moraine; a) (up left): large glacial boulder (d~2 m) along the densely
forested moraine b) (up right): subrounded and striated boulders and clasts along the well-shaped
moraine crest and; c (below): another glacially transported large boulder next to the path that runs
along the moraine ridge (backpack length ~0.6m for scale).

434 4.2 Geochemistry

The geochemistry of the samples is presented in Table 4. All analyses were conducted by the Acme labs in Canada (Bureau Veritas Mineral Laboratories). Bulk rock compositions refer to the sample prior to any etching or cleanup, while the target rock sample represents the final, clean mineral fraction that was dissolved for AMS analysis. Bulk rock compositions are used to calculate neutron-transport parameters, which are particularly important for samples with significant production from neutron capture (see Marrero et al., 2016b).

441 Table 4. Geochemistry of the serpentinized peridotite samples for ³⁶Cl dating. For major and minor
 442 elements, results are given for both bulk rock and target (processed) rock samples.
 443 (* ICP-ES, **ICP-MS, ***LiBO₂/Li₂B₄O₇ fusion & ICP-ES)

Major and minor element mass fraction (wt %)

Sample ID	SiO ₂	Al ₂ O ₃	Fe ₂ O ₃	MgO	CaO	Na ₂ O	K ₂ O	TiO ₂	MnO	Water (LOI)	CO ₂
Bulk rock samples*											
FLE-1	43.44	0.43	8.21	41.22	0.36	0.02	0.01	< 0.01	0.11	4.6	0.6
FLE-2	44.17	0.22	8.48	42.33	0.24	0.01	< 0.01	< 0.01	0.12	2.9	0.6
FLE-4	41.48	0.21	8.35	40.38	0.21	0.01	< 0.01	< 0.01	0.11	7.5	0.6
FLE-5	45.03	1.61	8.35	39.45	1.42	0.03	< 0.01	0.02	0.12	2.5	0.6
	Target rock samples**										
FLE-1	45.98	0.43	8.63	39.36	0.39	0.01	< 0.01	< 0.01	0.11	-	-
FLE-2	46.3	0.22	8.88	41.26	0.24	< 0.01	< 0.01	< 0.01	0.12	-	-
FLE-4	44.16	0.24	8.58	39.16	0.2	< 0.01	< 0.01	< 0.01	0.1	-	-
FLE-5	46.21	1.8	8.64	38.62	1.61	0.03	< 0.01	0.02	0.12	-	-
			Tra	ice elem	ent cor	ncentrati	ions (pp	m)			
Sample ID	В	Sm	Gd	U	Th	Li	V	Ba	Ni	Sc	Co
					Bulk	rock***					
FLE-1	<3	< 0.05	< 0.05	< 0.1	< 0.2	< 0.001	22	8	2388	6	123.6
FLE-2	<3	< 0.05	< 0.05	< 0.1	< 0.2	< 0.001	16	10	2473	5	126.5
FLE-4	<3	< 0.05	< 0.05	< 0.1	< 0.2	< 0.001	23	4	2470	4	123.6
FLE-5	<3	< 0.05	0.06	< 0.1	< 0.2	< 0.001	51	6	2214	11	113.3

Bulk rock compositions primarily reflect the proportions of minerals present. Based on 444 these compositions, these rock samples are peridotites/harzburgites with predominant 445 serpentine alteration (Dilek et al., 1997a; Kelemen et al., 2004). A rock density of 2.7 g cm⁻³ 446 was considered for all samples (Table 1), in accordance to the respective values for 447 448 ultramafic peridotites with medium to high serpentinization degree (>70%) from the Pindus 449 ophiolitic complex (Bonnemains et al., 2016). XRD analyses of highly serpentinized 450 ultramafic rocks from oceanic crust in the Mid-Atlantic Ridge showed that Loss On Ignition (LOI) can be attributed entirely to water content (Kelemen et al., 2004) whereas an average 451 452 value for CO₂ concentrations is 0.6 wt% (Kelemen et al., 2011). It is noted that the slight underestimation of the total volatile content is caused by the conversion of FeO to Fe_2O_3 during heating of the sample powders for LOI estimation (Kelemen et al., 2004). This approach was adopted in this paper, attributing the measured LOI entirely to water content and assuming a 0.6 wt% of CO₂ concentration for all samples (Table 4).

457 **4.3** ³⁶Cl exposure ages

The two samples FLE-1 and FLE-2 were taken from the largest (up to 1m diameter) and most stable boulders which were partly embedded along the ridge of a well-consolidated terminal moraine (Figure 12a) reducing the possibility of dating inaccuracies due to post depositional processes such as moraine dismantling and boulders toppling . FLE-1 and FLE-2 yielded ³⁶Cl exposure ages of 17.3 \pm 4.2 ka and 27.0 \pm 6.5 ka, respectively.



465	Figure 12. a) (Top): Sampled boulder on the well-consolidated terminal moraine (samples
466	FLE-1 &FLE -2); b) (Bottom): Sampled boulder on the crest of the less-consolidated
467	pronival deposits (sample FLE-4). Exact samples locations are given in Figures 5 and 6.
468	(Photos: October 2016)

Further upvalley, pronival deposits are less consolidated than the morainic deposits and are typically characterised by larger (1-5m diameter) and more angular boulders and the absence of a matrix consisting of gravels and fines (Hedding and Sumner, 2013). Two stable boulders along the most consolidated part of the pronival deposits were chosen for sampling (FLE-4 and FLE-5, Figure 12b). The ³⁶Cl exposure ages for these two samples were calculated at 20.2 ± 4.8 ka and 56.7 ± 10.0 ka respectively.

The apparent exposure ages of the four samples as well as the respective elemental contribution to total ³⁶Cl production as calculated with the CRONUScalc ³⁶Cl Exposure Age Calculator v2.2 are summarised in Table 5. All ages are within the Late Pleistocene as initially expected but most importantly samples FLE-2, FLE-4 and FLE-5 fall in the LGM interval within the respective uncertainties.

Table 5. Exposure ages, share of total ³⁶Cl production per element as calculated with CRONUScalc
 ³⁶Cl Exposure Age Calculator v2.2 for the considered samples. Uncertainties include analytical and
 production rate uncertainties. Reported percentages of ³⁶Cl production correspond to production from
 spallation and slow muons for Ca and K, low energy neutrons for Cl and spallation only for Fe and

T	. .
1	1
1	ı.

Results obtained with CRONUScalc ³⁶ Cl Exposure Age Calculator v2.2								
Sample	Age (ka)	Percentage of total ³⁶ Cl production (%)						
ID	ID Inge (iiii)	Cl	Ca	Κ	Fe	Ti		
FLE-1	17.3 ± 4.2	88.23	6.11	0	5.65	0		
FLE-2	27.0 ± 6.5	91.02	3.52	0	5.45	0		
FLE-4	20.2 ± 4.8	96.97	1.08	0	1.95	0		

	1	1				
FLE-5	56.7 ± 10.0	56.94	35.22	0	7.80	0.04

- 485
- 486 487

4.3.1 Implications of iron-rich ophiolitic lithologies on cosmogenic ³⁶Cl exposure dating

The glacial chronology of Mt Mavrovouni relies on the application of cosmogenic ³⁶Cl 488 489 surface exposure dating on highly serpentinized ophiolites. In this study, due to low Ca and K 490 concentrations, the cosmogenic ³⁶Cl has been mainly produced from Cl with a non-negligible 491 contribution from Fe (Table 5), making these production rates more important than in 492 samples of other lithologies. The relatively high uncertainties of the calculated ages are a result of the domination of ³⁶Cl production from the capture of thermal neutrons by ³⁵Cl in 493 494 the rock and the higher uncertainty associated with the production from this pathway 495 (Marrero et al, 2016a; Asimov and Ivy-Ochs, 2009).

The Fe pathway accounts for \sim 2-8% of the total ³⁶Cl production (Table 5), which is much 496 497 higher than the 1-2% combined Ti and Fe contributions in most common rock types (Marrero 498 et al., 2016a), so it has not been included as a calibrated parameter in recent calibrations (e.g. 499 Schimmelpfennig et al., 2009; 2011; Marrero et al., 2016a). In our case, the rock samples are 500 characterised by high concentrations of Fe₂O₃ (8-8.5%) (Table 4). As the current version of 501 the CRONUScale online calculator (v2.1; 502 http://cronus.cosmogenicnuclides.rocks/2.1/html/cl/; Marrero et al., 2006b) has not been 503 specifically calibrated for production rates from Fe spallation, significant production from Fe 504 was investigated further here. The exposure ages of the samples were recalculated using a 505 of modified version the original CRONUScale code (v2.2, available on https://bitbucket.org/cronusearth/cronus-calc/; accessed 15 Sept 2021). In this version, new 506 Fe production rates of 1.29 \pm 0.11 atoms ³⁶Cl (g Fe)⁻¹ yr⁻¹ as reported from Moore and 507 508 Granger (2019) are incorporated into CRONUScalc and used in conjunction with the LSDn scaling model as described in Anjar et al. (2021). This required recalibrating the main ³⁶Cl 509

510 production rates, resulting in <1% change in the production rates for the main pathways 511 (Anjar et al., 2021) when compared to the previous production rates (Marrero et al., 2016a; 512 2021). The results obtained show negligible differences (<1%) in the resulting ages compared 513 with the results obtained with the latest online version (v2.1) of the calculator. Moore and 514 Granger (2019) underline that additional data are needed to confirm the scaling behaviour 515 described in their work, so high-Fe samples like these could be used to contribute towards 516 this effort.

517 **5 Discussion**

518 5.1 Glacial chronology and interpretation

519 Sampling was limited to the stratigraphically youngest set of glacial deposits in the 520 Mnimata valley (Figure 6). The sampling strategy was dictated by the aim to establish a 521 preliminary chronology of this glacial/periglacial sequence and confirm that its formation 522 falls within the LGM as suggested by morphostratigraphic correlations of moraines within the 523 Pindus mountains (Mt Tymphi, Mt Smolikas and Mt Mavrovouni; Figure 1). However, the 524 small number of ages and the high level of uncertainty in the calculated ages means that additional data are needed in order to establish a tighter and reliable chronology of cold 525 526 events on Mt Mavrovouni. Next, a preliminary chronology according to the obtained ³⁶Cl surface exposure ages is presented. 527

The ³⁶Cl exposure ages for the main terminal moraine samples FLE-1 and FLE-2 (Unit 2 in Table 3, Figure 4 and Figure 6) were 17.3 ± 4.2 ka and 27.0 ± 6.5 ka, respectively (Table 5). The older age is considered to be the most representative for moraine deposition whilst the younger one may represent a period of boulder toppling or exhumation (Ivy-Ochs et al., 2006a, 2006b, 2007; Ivy-Ochs and Kober, 2008; Ivy-Ochs and Briner, 2014). This is because sample FLE-1 (which yielded the younger age) was taken from the proximal (inner) side of the moraine which is more susceptible to degradation and mass wasting processes. FLE-2 535 (which yielded the older age) was taken from one of the highest points on the moraine ridge 536 making it less likely to have undergone significant toppling or exhumation (Ivy-Ochs et al., 537 2006a, 2006b, 2007). Assuming the mean of the two ages as landform age was not considered 538 as it is susceptible to significant inaccuracies (Ivy-Ochs et al., 2007), especially if incomplete 539 exposure and moraine dismantling are suspected (Applegate et al., 2010; D'Arcy et al., 540 2019). Thus, in this preliminary chronology this moraine is considered to have been formed 541 by an advancing cirque glacier when it reached its maximum extent close in time to the 542 global LGM interval (27.5-23.3 ka; Hughes and Gibbard, 2015) as the age of sample FLE-2 543 falls within this interval but additional data is in any case needed to strengthen this 544 chronology. This age also provides the maximum age of formation of Unit 2glacial deposits on Mt Mavrovouni which falls close to the LGM interval within the calculated age 545 546 uncertainties.

547 As the geomorphological evidence (terminal moraine and cirque walls) define sufficiently 548 the limits of this palaeoglacier it was possible to use a geographical information systems 549 approach (GIS) to calculate its palaeo-ELA at 2090m above modern sea level. In particular, 550 the surface, thickness and ELA of the former glaciers were reconstructed using the semi-551 automated GIS tools based on the numerical technique of Benn and Hulton (2010) and 552 developed by Pellitero et al. (2015; 2016). The ELA was calculated with the adaptation of the 553 classic area- altitude balance ratio (AABR) method (Osmaston, 2005) using a balance ratio 554 (BR) of 1.6, which is the average obtained on present-day glaciers in other Mediterranean 555 mountains (Rea, 2009).

The stratigraphically youngest deposits within the Mnimata sequence (Unit 3 in Table 3, Figure 4 and Figure 6) are interpreted as relict pronival ramparts. More importantly, their preliminary age of deposition discussed here marks a cold period with persistent snow/ice cover or permafrost occurrence whilst at the same time constitutes the lower limit for the 560 timing of deposition of the Mnimata sequence. The uppermost part of this set of deposits 561 (FLE-4) and that at the western flank of the upper valley (FLE-5) were expected to have formed synchronously regardless of their different altitude as they belong to two 562 563 morphologically and compositionally similar ridges expanding along the W-E and S-N axes respectively and both have been deposited directly below the slopes above them. However, 564 565 the samples yielded ages of 20.2 ± 4.8 ka and 56.7 ± 10.0 ka respectively. The most 566 representative age for the formation of these features is considered to be the younger one as 567 the pronival ramparts in question are stratigraphically younger than the terminal moraine 568 ridge that was dated at 27.0 ± 6.5 ka. Moreover, the FLE-4 sample was taken from a large 569 and well stabilised boulder on the highest point of the pronival rampart within a section of 570 angular deposits lacking finer material and therefore minimising the probability of 571 exhumation or other mass wasting processes (Allard et al., 2020). On the other hand, the FLE-5 age could have been affected by inheritance of ³⁶Cl atoms from previous exposure. 572 573 However, marked inheritance in moraine boulders (and similarly in pronival ramparts) is rare 574 (Heyman et al., 2011) and incomplete exposure is more likely to be an issue (Ivy-Ochs and 575 Briner, 2014). Therefore, a more probable interpretation is that the morphology of this 576 sedimentary unit is composite. It is likely that an older lateral moraine associated with the stratigraphically older Unit 1 pre-LGM deposits was later partly overlapped by a nested 577 578 pronival rampart. In this case, the moraine itself became, once the glacier had disappeared, a 579 starting ridge at the base of the slope which then evolved into a pronival rampart. The age of 580 this sample could then represent a period of boulder exhumation. Additional dating data are 581 also needed in this case to support this preliminary chronology. The deposition age of Unit 3 582 sediments are is thus here considered at 20.2 ± 4.8 ka, probably within the LGM interval but 583 with a considerable level of uncertainty as the respective age range indicates.

584 The most extensive glaciation phase is represented by a single morphostratigraphic unit 585 (Unit 1 in Table 3, Figure 4 and Figure 6). This unit may represent more than one phase of 586 glaciation, possibly widely separated in time, but it was not possible to distinguish multiple 587 moraine units that correspond to different glacial stages, possibly widely separated in time, 588 but it was not possible to distinguish multiple moraine units that correspond to different 589 glacial stages. Nevertheless it is clearly distinguished from Units 2 and 3 as these 590 stratigraphically older moraines are at lower altitudes and show considerably more signs of 591 erosion and higher level of soil development. These moraines remain undated but, on the 592 basis of morphostratigraphic correlations (relative stratigraphic position, elevation, erosion 593 and soil development) with the moraines in the nearby Mt Tymphi (Woodward et al., 2004; 594 Hughes et al., 2006a) as well as in Mt Chelmos in southern Greece (Pope et al., 2017; Figure 595 1) and in the mountains of Montenegro (Hughes et al. 2010, 2011), they are likely Middle 596 Pleistocene in age. Particularly, this glacial phase may correspond to the Skamnellian 597 (MIS12) and/or the Vlasian Stage (MIS6) of northern Greece.

598 5.2 The Glacial history of the Pindus Mountains and Greece in a regional context

599

5.2.1 Pre-LGM Pleistocene glaciations

600 The most extensive glacial phases in the mountains of Greece most probably took place 601 during Middle Pleistocene and particularly during MIS 12 (Skamnellian Stage) and MIS 6 602 (Vlasian Stage). This was established by the studies on Mt Tymphi (Woodward et al., 2004; 603 Hughes, 2004; Hughes et al., 2006a) and in the mountains of Montenegro (Hughes et al., 604 2010, 2011) based on maximum U-series ages from secondary calcites present in limestone-605 derived moraines/till. It should be noted that the ages of the Skamnellian Stage moraines are 606 beyond the upper limit of U-series dating which is 350 ka (Woodward et al., 2004; Hughes et al., 607 2006a). It is important to recognise that as U/Th ages denote the age of secondary calcites 608 formation sometime after deposition and in this case during the more favourable warm

interglacial periods, the oldest ages for a particular deposit can be used to infer glacial activity during a previous cold stage (Woodward et al., 2004). For this reason, the ages from the older moraines (>350 ka) indicate that calcites formation was associated with MIS 11 (or older) although the precise ages are unknown (Woodward et al., 2004; Hughes et al., 2006a). Taking also into account that the next glacial period preceding 350ka (MIS 11) is MIS 12 which is considered to be the most extreme climatic glacial interval of the last ~500 ka (Tzedakis et al., 2003) the deposition of these moraines was ascribed to this interval (Hughes et al., 2006a).

This chronology could potentially be independently tested with the application of ³⁶Cl surface exposure dating to the ice-scoured bedrock recorded below the twin tarns in the Mnimata valley in order to constrain the timing of the most extensive glacial phase on Mt Mavrovouni (Unit 1 in Table 3; Figure 3). However, it is likely that exposure dating on such old surfaces may yield just minimum ages due to surface erosion, although it should be a target for future research.

622

5.2.2 Glaciations during the global LGM

The LGM ³⁶Cl dates presented in this paper from ophiolite-derived moraines on Mt 623 Mavrovouni are consistent with the ³⁶Cl dates from limestone moraines on the nearby Mt 624 Tymphi (Allard et al., 2020), suggesting a Late Pleistocene local glacial maximum close in 625 626 timing to the global LGM interval (27.5-23.3 ka) within the errors of the calculated ages. In particular, the largest Late-Pleistocene glaciers on Mt Tymphi reached their terminal 627 positions no later than $25.7 \pm 2.6 - 29.0 \pm 3.0$ ka and had an ELA of 2016m a.s.l. (Allard et al., 628 629 2020). Glaciers had retreated to the high circues by 24.5 ± 2.4 ka (Allard et al., 2020) during 630 Heinrich Stadial 2 (HS2: 26.5 -24.3 ka; Sanchez Goñi and Harrison, 2010). This timing of a near-LGM late Pleistocene glacier maximum is confirmed by the ³⁶Cl geochronology of 631 632 ophiolitic glacial boulders from a terminal moraine on Mt Mavrovouni presented here, indicating stabilisation of the most extensive Late Pleistocene glaciers at 27.0 ± 6.5 ka. On 633

nearby Mt Smolikas (Figure 1), the well-formed moraines at 2000-2200m a.s.l., which have
been ascribed to the last cold stage (MIS5d-2) but remain undated (Hughes et al., 2006d),
may also be attributed to a glacial advance phase prior to, or within, the LGM.

637 The timing constraint of a local Late Pleistocene glacial maximum in the Pindus mountains in northwest Greece during the LGM interval is in good agreement with well-638 639 preserved outwash sediments dating to $28.2 \pm 7.0 - 24.3 \pm 2.6$ ka (U-series; ESR, TL ages; Lewin et al., 1991; Hamlin et al., 2000; Macklin and Woodward, 2009 and references 640 641 therein) in the Voidomatis River catchment which drains the southern part of Mt Tymphi 642 including extensively glaciated slopes. This is also consistent with the Ioannina basin pollen 643 record about 30km southwest from Mt Mavrovouni (Tzedakis et al., 2002; Figure 1), 644 indicating cool and wet conditions, most favourable for glacier growth, at 30-25 ka (see discussion in Allard et al., 2020). The late half of the LGM interval (25.5 - 23.3 ka) is less 645 646 favourable for a local glacial maximum despite coinciding with climatic deterioration during 647 HS2 and a marked regional temperature depression between 25.6 and 23.2 ka (Macklin et al., 648 1997; Galanidou et al., 2000; Hughes, 2004). This is because cold and drier conditions 649 reduced regional moisture supply inhibiting glacial growth (see discussion in Allard et al., 650 2020).

In the Peloponnese in southern Greece, Pope et al. (2017) showed that Late Pleistocene 651 652 glaciers on Mt Chelmos (Figure 1) reached their maximum extent at $36.5 \pm 0.9 - 28.6 \pm 0.6$ 653 ka with a mean ELA of 2046 m a.s.l. (Pope et al., 2017 -recalculated ages by Allard et al., 2020) suggesting that glaciers from MIS 3 to 2 in the circues of Mount Chelmos are likely to 654 have oscillated with varying climatic conditions, especially in response to millennial-scale 655 656 shifts between cold/dry and cool/wet conditions in Greece (Leontaritis et al., 2020; see also discussion in Hughes et al., 2006c). The results here $(27.0 \pm 6.5 \text{ ka})$ cannot be used to rule out 657 658 a pre-LGM advance within the Late Pleistocene, taken into consideration that this age is more

659 likely to represent a minimum age of exposure after the glacier had retreated from the 660 moraine (and especially given the assumption of negligible erosion in the age calculation). 661 However, given the limited sample size and although the presented chronology is well 662 supported by local and regional morphostratigraphic correlations, more data is needed to 663 build a more robust age model.

664 As regards the calculated ELAs of LGM palaeoglaciers across Greece a crucial issue when attempting comparisons is the consideration of the tectonic uplift history of the different massifs 665 (Giraudi and Giaccio, 2015). The North Pindus mountains are characterised by estimated 666 tectonic uplift rates of 0.4–0.8 mm/yr corresponding to a total uplift of 10-20m for the last 25ka 667 668 although rates might be higher (King and Bailey, 1985). These roughly estimated rates regard a wide area (>9000 km²) with many local faults in the numerous massifs and include significant 669 uncertainties. (Leontaritis, 2021). It is therefore likely that uplift rates may vary for each 670 671 mountain area and especially between the limestone-dominated Mt Tymphi and the ophiolitic Mt 672 Mavrovouni. Thus, any conclusions derived from ELA comparisons between these massifs 673 may be problematic. Tectonic movements are even more active in the northern Peloponnesus 674 area, where uplift rates have been estimated at 1.1-1.3 mm/yr over the last 350-500ka 675 corresponding to a total uplift of 37-40m for the last 25ka (Armijo et al., 1996; De Martini et al., 676 2004; McNeill and Collier, 2004).

The first estimates of ELAs of LGM palaeoglaciers on Mt Mavrovouni (2090m a.s.l.), Mt Tymphi (~2000m a.s.l.) and Mt Chelmos (~2010m a.s.l.) indicate that glaciers during the LGM may have formed under similar climatic conditions across Greece. However, given the uncertainties in the uplift history of these mountains this conclusion should be considered with caution.

682 A pre-LGM local Late Pleistocene glacier maximum is evidenced in other Mediterranean 683 mountains (Leontaritis et al., 2020). In particular, similar pre-LGM glacier advance phases 684 have been recorded in the Italian Apennines (33-27 ka; Giraudi, 2012; Giraudi and Giaccio, 2015 and references therein), the Pyrenees (García-Ruiz et al., 2010), the Segundera and 685 686 Cabrera mountain ranges in northern Spain (33 ka; Rodriguez-Rodriguez et al., 2011), the 687 Sierra Nevada in southern Spain (30-35 ka; Gómez-Ortiz et al., 2012; Palacios et al., 2016) and the western and central Taurus Range in Turkey $[35 \pm 2.5 - 28.1 \pm 2.6 \text{ ka} \text{ on Mt Akdağ}]$ 688 689 (Sarıkaya et al., 2014); $46.0 \pm 7 - 29.8 \pm 2.3$ ka on Mount Bolkar (Çiner and Sarıkaya, 2017); 690 29.7 ± 2.9 ka on the Dedegöl Mountains (Köse et al., 2019). Glacial advance during MIS3/early MIS2 in these areas has been associated with the prevalence of optimal cold and 691 692 wet conditions (Oliva et al., 2019).

693

5.2.3 After the global LGM

At a global level, the LGM is succeeded by an interval associated with changes on the 694 northern summer insolation induced by orbital forcing that resulted in the onset of 695 696 Termination I at high latitudes and mountain regions at 19–20 ka, as well as an abrupt rise in 697 sea level (Clark et al., 2009; Shakun et al., 2015). On Mt Mavrovouni in Greece, the 698 presented evidence from periglacial features (Unit 3 in Table 3; FLE-4 in Table 5 and section 699 5.1) suggests that after the LGM, cold conditions persisted until 20.2 \pm 4.8 ka but were 700 unable to sustain dynamic glaciers. The deposition of pronival ramparts has been associated 701 with the presence of perennial snow/nevé fields within the topographically shaded glacial 702 cirque slopes and the increased debris supply due to freeze-thaw weathering of the cirque 703 walls. Furthermore, on Mt Tymphi, initial results suggest that small glaciers (<0.6 km²) 704 persisted only in the topographically shaded northeast circues up until 18.0 ± 1.9 ka, (Allard 705 et al., 2020). The presence of rock glaciers below these small cirque glaciers, which are 706 stratigraphically younger than the circue moraines formed at 25.7 ± 2.6 ka (Allard et al., 707 2020), has been interpreted as the result of arid and cold climate conditions in the interval 25-708 20 ka (Hughes et al., 2003). The evidence from Mt Mavrovouni and Mt Tymphi thus suggests

709 unfavourable (cold and arid) conditions for glacier development during this transitional phase 710 from the LGM to the Late-glacial but cold/humid enough to preserve perennial snow fields 711 (i.e. nevé fields), permafrost and rock glaciers as well as small glaciers in topographically 712 favourable positions. This is consistent with other proxies derived from Lake Ioannina -713 approximately 30 km south of Mt Tymphi and Mt Mavrovouni (Figure 1) – which indicate 714 locally cold and drier climate persisting during this period that would have inhibited glacier 715 development (see discussion in Allard et al., 2020), such as low lake levels between 22 and 716 20 ka (Frogley, 1998) and a drop of temperatures by 7-10°C with annual rainfall around 600 717 mm as it has been estimated by the analysis of the lacustrine pollen record (Tzedakis et al., 718 2002). Finally, a decline in limestone-derived fine sediment input from 24.3 \pm 2.6 to 19.6 \pm 719 3.0 ka (U-series ages) in the Voidomatis River record implies shrinking glaciers in its 720 headwaters in the south-facing cirques of Mt Tymphi compared to the earlier part of the 721 LGM (Macklin et al., 1997). The younger age limit is consistent with unfavourable 722 conditions for glacial growth and the deposition of pronival ramparts on Mt Mavrovouni and 723 overlaps within uncertainty with a possible moraine deposition in the northeast circues of Mt 724 Tymphi discussed above, thus giving some support to this initial evidence for small 725 glaciers/neves in the 20-18 ka interval (Allard et al., 2020). Nonetheless, more data are 726 needed from this period in the Pindus Mountains in order to build a more robust age model.

727

5.2.4 The Pindus Mountains: a summary

The recently produced geochronological data for the Last Glacial Cycle (MIS 5d-2) in the mountains of Greece have proved crucial for addressing the most important temporal gap in the geochronology of the glacial history of Greece (Leontaritis et al., 2020). The Late Pleistocene ³⁶Cl surface exposure ages have been carefully examined in the current glacial framework of the Pindus Mountains following recommended approach of Ivy-Ochs and Kober (2008). This includes geomoprhological field studies, local and regional 734 morphostratigraphic correlations (Palmentola et al., 1990; Boenzi et al., 1992; Woodward et 735 al., 2004; Hughes, 2004; Hughes et al., 2006a; 2006d; Allard et al., 2020) as well as independent age constraints (U-series - Hughes et al., 2006a; ³⁶Cl dating of limestone-736 dominated moraines - Allard et al., 2020; ³⁶Cl dating of ophiolite-dominated moraines - this 737 738 paper). However, although the Late Pleistocene glacial record of the Pindus mountains in 739 Greece is today one of the best-established and most accurately dated in the Balkans, the 740 existence and dynamics of glaciers in the Pindus mountains during the cold events of the 741 Late-glacial (17.5-11.7 ka; Rasmussen et al., 2006, 2014) remains poorly elucidated. Late-742 glacial features in the Pindus mountains are absent both on Mt Mavrovouni and on Mt 743 Tymphi (Allard et al., 2020) and their presence seems to be limited to Mt Smolikas (Hughes 744 et al. 2006d; Leontaritis et al., 2020), where four discrete phases of Pleistocene glacial 745 activity are recognised (MIS12; MIS6; LGM and post-LGM; Hughes et al., 2006d). The Mt 746 Smolikas post-LGM glacial phase might correspond to the Younger Dryas (Hughes, 2004; 747 Hughes et al., 2006d). The glacial sequence on Mt Smolikas is the most complete recorded 748 glacial sequence in the Pindus mountains (Leontaritis et al., 2020) but its potential has only 749 been partially explored as its ophiolitic lithology has prevented (until now) the dating of its 750 moraines with absolute dating methods (Hughes et al., 2006a; Woodward and Hughes, 2011). The applicability of the cosmogenic ³⁶Cl surface exposure dating method to ophiolites 751 752 demonstrated here opens up the possibility of a future dating program on Mt Smolikas.

753 6 Conclusions

In addition to providing important new insights to the glacial geomorphology of the Pindus Mountains this paper presents new surface exposure age results from a pilot study using ³⁶Cl to date ophiolite glacial boulders. Despite the small number of samples and relatively large uncertainties, these ages confirm that the last glaciation on Mt Mavrovouni occurred during the last glacial cycle and most probably during the LGM. Moreover they are well supported by local and regional morphostatigraphical correlations and are consistent with ³⁶Cl surface exposure ages from limestone-derived moraines on the nearby Mt Tymphi as well as the Voidomatis River record within the same massif and the Ioaninna basin pollen record. This study provides confidence in the suitability of ³⁶Cl dating for iron-rich ophiolites using improved production rates from iron spallation, meaning that future studies can provide additional chronology for the highest peaks of the Pindus and the wider Balkans which are formed of a similar lithology.

766 The presented preliminary chronology was based on the geomorphological study, on the 767 obtained ages as well as on the established morphostratigraphic correlations. At least three 768 distinct Pleistocene cold phases were identified. Glaciers reached their local Late Pleistocene 769 maximum within the global LGM interval at 27.0 \pm 6.5 ka. Cold conditions persisted until 770 20.2 ± 4.8 ka when a combination of retreating glaciers, permanent snow fields, permafrost 771 and increased debris supply due to freeze-thaw weathering of the cirque walls led to the 772 formation of periglacial landforms such as rock glaciers and pronival ramparts. This evidence 773 suggests unfavourable (cold and arid) conditions for glacier development during this 774 transitional phase from the global LGM to the Late-glacial but cold/humid enough to 775 preserve perennial snow fields (i.e. nevé fields) and small glaciers in topographically 776 favourable positions supporting the hypothesis of increasing aridity prevailing across Western 777 Balkans after the global LGM. The geomorphological and sedimentological evidence of a 778 more extensive, pre-LGM glaciation phase(s) is also evident. This can be attributed to the 779 Middle Pleistocene (MIS 12/MIS 6) on the basis of regional morphostratigraphic correlations.

780 Acknowledgements

We would like to thank Dr Costas Athanassas for his help in collecting and crushing the samples. We are also thankful to Dr. Pierre Valla and an anonymous reviewer for their constructive comments during the review process of this article.

784 **References**

- Allard, L.J., Hughes, P.D., Woodward, J.C., Fink, D., Simon, K., Wilcken, K.M. (2020). Late
 Pleistocene glaciers in Greece: A new ³⁶Cl chronology. *Quaternary Science Reviews* 245, 1-27.
 https://doi.org/10.1016/j.quascirev.2020.106528
- Anavasi (2016). Valia Kalda Vasilitsa 1:50,000 hiking map [Topo 50, 6.4]. Anavasi Maps & Guides,
 Athens, Greece.
- Anjar, J., Akçar, N., Larsen, E.A., Lyså, A., Marrero, S., Mozafari, N., Vockenhuber, C. (2021).
- Cosmogenic Exposure Dating (³⁶Cl) of Landforms on Jan Mayen, North Atlantic, and the Effects
 of Bedrock Formation Age Assumptions on ³⁶Cl Ages. *Geosciences 11*, 390.
 https://doi.org/10.3390/geosciences11090390
- Applegate, P.J., Urban, N.M., Laabs, B.J.C., Keller, K., Alley, R.B. (2010). Modeling the statistical
 distributions of cosmogenic exposure dates from moraines. *Geoscientific Model Development* (*GMD*) 3, 293-307. https://doi.org/10.5194/gmd-3-293-2010
- Armijo, R., Meyer, B.G., King. G.P., Rigo, A., Papanastassiou, D. (1996). Quaternary evolution of the
 Corinth Rift and its implications for the Late Cenozoic evolution of the Aegean. *Geophysical Journal International 126*, 11-53. https://doi.org/10.1111/j.1365-246X.1996.tb05264.x
- Asimov, V. And Ivy-Ochs, S. (2009). How well do we understand production of ³⁶Cl in limestone and dolomite? *Quaternary Geochronology* 4, 462-474. https://doi.org/10.1016/j.quageo.2009.08.005
- Bahr, D.B., Pfeffer, W.T., Sassolas, C. and Meier, M.F. (1998) Response time of glaciers as a
 function of size and mass balance:1. Theory. *Journal of Geophysical Research 103*, 9777-9782.
 https://doi.org/10.1029/98JB00507
- Balco, G. and Schaeffer, J.M. (2006). Cosmogenic nuclide and varve chronologies for the
 deglaciation of southern New England. *Quaternary Geochronology 1*, 15-28.
 https://doi.org/10.1016/j.quageo.2006.06.014
- Boenzi, F., Palmentola, G., Sanso, P. and Tromba, F. (1992). Le Tracce Glaciali Del Massiccio Dello
 Smolikas (Catena Del Pindo Grecia). *Rivista Geografica Italiana* 99, 379-393.
- Bourcart J. (1922). Les Confins Albanais Administrés Par La France (1916-1920): Contribution a la
 Géographie Et a la Géologie de l'Albanie Moyenne. Paris, France: Librairie Delagrave, pp. 104.
- Benn, D.I. and Ballantyne, C.K. (2005). Palaeoclimatic reconstruction from Loch Lomond Readvance
 glaciers in the West Drumochter Hills, Scotland. *Journal of Quaternary Science 20*, 577–592.
 https://doi.org/10.1002/jqs.925
- 815 Benn, D.I. and Hulton, N.R.J. (2010). An Excel (TM) spreadsheet program for reconstructing the
 816 surface profile of former mountain glaciers and ice caps. *Computers and Geosciences 36*, 605–
 817 610. https://doi.org/10.1016/j.cageo.2009.09.016
- 818 Bonnemains, D., Carlut, J., Escartin, J., Mevel, C., Andreani, M., Debret, B. (2016). Magnetic
 819 signatures of serpentinization at ophiolite complexes. *Geochemistry Geophysics Geosystems* 17,
 820 2969–2986. https://doi.org/10.1002/2016GC006321
- Chadwick, O.A., Hall, R.D., Phillips, F.M. (1997). Chronology of glacial advances in the central
 Rocky Mountains. *Geological Society of America Bulletin 109*, 1443–52.
 https://doi.org/10.1130/0016-7606(1997)109<1443:COPGAI>2.3.CO;2
- 824 Chandler, B.M.P., Lovell, H., Boston, C.M., Lukas, S., Barr, I.D., Benediktsson, Í.Ö., Benn, D.I.,
- 825 Clark, C.D., Darvill, C.M., Evans, D.J.A., Ewertowski, M.W., Loibl, D., Margold, M., Otto, J.-C.,
- Roberts, D.H., Stokes, C.R., Storrar, R.D., Stroeven, A.P. (2018). *Glacial geomorphological*
- 827 *mapping: A review of approaches and frameworks for best practice.* Earth Science Reviews 185,
 828 806-846. https://doi.org/10.1016/j.earscirev.2018.07.015
- Ciner, A. and Sarıkaya, M.A. (2017). Cosmogenic 36Cl Geochronology of late Quaternary glaciers on
- the Bolkar Mountains, south central Turkey. IN: P., Hughes & J., Woodward (Eds.). Quaternary

- Glaciation in the Mediterranean Mountains. London: Geological Society of London Special
 Publications 433, pp. 271-287. https://doi.org/10.1144/SP433.3
- Clark ,P.U., Dyke, A.S., Shakun, J.D., Carlson, A.E., Clark, J., Wohlfarth, B., Mitrovica, J.X.,
 Hostetler, S.W., McCabe. A.M. (2009). The Last Glacial Maximum. *Science* 325, 710-714.
 https://doi.org/10.1126/science.1172873Clark
- B36 D'Arcy, M., Schildgen, T.F., Strecker, M.R., Wittmann, H., Duesing, W., Mey, J., Tofelde, S.,
 Weissmann, P., Alonso, R.N. (2019). Timing of past glaciation at the Sierra de Aconquija,
 northwestern Argentina, and throughout the Central Andes. *Quaternary Science Reviews 204*, 3757. https://doi.org/10.1016/j.quascirev.2018.11.022
- B40 Darvill, C.M. (2013). Cosmogenic nuclide analysis. IN: *Geomorphological Techniques* (pp. 1-25).
 London: British Society for Geomorphology.
 http://geomorphology.org.uk/sites/default/files/geom_tech_chapters/4.2.10_CosmogenicNuclideA
 nalysis.pdf
- B44 De Martini, P.M., Pantosti, D., Palyvos, N., Lemeille, F., McNeill, L.C., Collier, R.E.L. (2004). Slip
 rates of the Aigion and Eliki Faults from uplifted marine terraces, Corinth Gulf, Greece. *Comptes Rendus Geoscience 336*, 325–334. http://doi.org/10.1016/j.crte.2003.12.006
- Besilets, D., Zreda, M., Almasi, P.F., Elmore, D., (2006). Determination of cosmogenic ³⁶Cl in rocks
 by isotope dilution: innovations, validation and error propagation. *Chemical Geology 233*, 185195. https://doi.org/10.1016/j.chemgeo.2006.03.001
- Dilek, Y., Kempton, P.D., Thy, P., Hurst, S.D., Whitney, D., and Kelley, D.S. (1997). Structure and
 petrology of hydrothermal veins in gabbroic rocks from Sites 921 to 924, MARK area (Leg 153):
 alteration history of slow-spread lower oceanic crust. IN: Karson, J.A., Cannat, M., Miller, D.J.,
 and Elthon, D. (Eds.), *Proc. ODP, Sci. Results*, *153: College Station, TX (Ocean Drilling Program*). doi:10.2973/odp.proc.ir.153.1995
- Bupuy, C., Dostal, J., Capedri, S., Venturelli, G. (1984). Geochemistry and petrogenesis of
 ophiolites from Northern Pindos (Greece). *Bulletin of Volcanology* 47, 39-46.
 https://doi.org/10.1007/BF01960539
- Finkel, R. C., Owen, L. A., Barnard, P. L., Caffee, M. W. (2003). Beryllium-10 dating of Mount
 Everest moraines indicates a strong monsoonal influence and glacial synchroneity throughout the
 Himalaya. *Geology 31*, 561–564. https://doi.org/10.1130/00917613(2003)031<0561:BDOMEM>2.0.CO;2
- Frogley, M.R. (1998). *The Biostratigraphy, Palaeoecology and Geochemistry of a Long Lacustrine Sequence from NWGreece* (Thesis). Cambridge: University of Cambridge.
 https://doi.org/10.17863/CAM.16400
- Fotiadi, A.K., Metaxas, D.A. and Bartzokas, A. (1999). A statistical study of precipitation in
 northwest Greece. *International Journal of Climatology 19*, 1221-1232.
 https://doi.org/10.1002/(SICI)1097-0088(199909)19:11<1221::AID-JOC436>3.0.CO;2-HFurlan,
- B68 D. (1977). The Climate of Southeast Europe. IN: Wallen, C.C. (ed.) *Climates of Central and*B69 Southern Europe. Elsevier: Amsterdam. p. 185-223.
- Galanidou, N., Tzedakis, P.C., Lawson, I.T., Frogley, M.R. (2000). A revised chronological and
 paleoenvironmental framework for the Kastritsa rockshelter, northwest Greece. Antiquity 74, 349355. https://doi.org/10.1017/S0003598X00059421
- Garcia-Ruiz, J.M., Moreno, A., Gonzalez-Samperiz, P., Valero-Garces, B.L., Marti-Bono, C. (2010).
 La cronologia del ultimo ciclo glaciar en las montanas del Sur de Europa. Una revision. *Revista Cuaternario y Geomorfología 24*, 35–46.
- Giraudi, C. (2012). The Campo Felice Late Pleistocene glaciation (Apennines, central Italy). *Journal of Quaternary Science* 27, 432-440. https://doi.org/10.1002/jqs.1569.

- Giraudi, C. and Giaccio, B. (2015). Middle Pleistocene glaciations in the Apennines, Italy: new
 chronological data and preservation of the glacial record. IN: Hughes, P.D. and Woodward, J.C.
 (eds), *Quaternary Glaciation in the Mediterranean Mountains*. London: Geological Society of
 London Special Publications 433, pp. 161-178. https://doi.org/10.1144/SP433.1
- 882 Gómez-Ortiz, A., Palacios, D., Palade, B., Vazquez-Selem, L., Salvador-Franch, F. (2012). The
 883 deglaciation of the Sierra Nevada (Southern Spain). *Geomorphology 159-160*, 93-105.
 884 <u>https://doi.org/10.1016/j.geomorph.2012.03.008</u>
- Gosse, J.C. and Phillips, F.M. (2001) Terrestrial in situ cosmogenic nuclides: theory and application.
 Quaternary Science Reviews 20, 1475-1560. https://doi.org/10.1016/S0277-3791(00)00171-2
- Gosse, J.C., Klein, J., Evenson, E.B., Lawn, B., Middleton, R. (1995). Beryllium-10 dating of the
 duration and retreat of the last Pinedale glacial sequence. *Science* 268, 1329-1333
 https://doi.org/10.1126/science.268.5215.1329
- Gouvas, M. and Sakellariou, N. (2011). Climate and forest vegetation of Greece. National
 Observatory of Athens, Institute of Environmental Research and Sustainable Development,
 Technical Library Report Nr: 01/2011 (in Greek).
- Hamlin, R.H.B., Woodward, J.C., Black, S., Macklin, M.G. (2000). Sediment fingerprinting as a tool
 for interpreting long-term river activity: the Voidomatis basin, Northwest Greece In: Foster, I.D.L.
 (Eds.), *Tracers in Geomorphology*. Chichester, UK: Wiley, pp. 473–501.
- Hedding, D. W., and Sumner, P. D. (2013). Diagnostic Criteria for pronival ramparts: Site,
 Morphological and sedimentological characteristics. *Geografiska Annaler. Series A, Physical Geography*, 95, 315–322. http://www.jstor.org/stable/43870695
- Heyman, J., Stroeven A.P., Harbor, J.M., Caffee, M.W. (2011). Too young or too old: Evaluating
 cosmogenic exposure dating based on an analysis of compiled boulder exposure ages. *Earth and Planetary Science Letters 302*, 71-80. https://doi.org/10.1016/j.epsl.2010.11.040
- Hughes P.D. (2004). Quaternary glaciation in the Pindus Mountains, northwest Greece. PhD thesis,
 University of Cambridge.
- Hughes, P.D. (2007). Recent behaviour of the Debeli Namet glacier, Durmitor, Montenegro. *Earth Surface Processes and Landforms 10*, 1593-1602. https://doi.org/10.1002/esp.1537
- Hughes, P.D. (2010a). Little Ice Age glaciers in Balkans: low altitude glaciation enabled by cooler
 temperatures and local topoclimatic controls. *Earth Surface Processes and Landforms 35*, 229–
 241. https://doi.org/10.1002/esp.1916
- Hughes, P.D. (2010b). Geomorphology and Quaternary stratigraphy: The roles of morpho-, litho-, and
 allostratigraphy. *Geomorphology 123*, 189-199. https://doi.org/10.1016/j.geomorph.2010.07.025
- Hughes, P.D. and Gibbard, P.L. (2015). A stratigraphical basis for the Last Glacial Maximum (LGM).
 Quaternary International 383, 174-185.
- Hughes, P.D., Woodward, J.C., Gibbard, P.L., Macklin, M.G., Gilmour, M.A., Smith G.R. (2006a).
 The glacial history of the Pindus Mountains, Greece. *Journal of Geology 114*, 413-434.
- Hughes, P.D., Woodward, J.C., Gibbard, P.L. (2006b). Middle Pleistocene glacier behaviour in the
 Mediterranean: sedimentological evidence from the Pindus Mountains, Greece. *Journal of the Geological Society, London 163*, 857-867.
- Hughes, P.D., Woodward J.C., Gibbard, P.L. (2006c). Late Pleistocene glaciers and climate in the
 Mediterranean, *Global and Planetary Change 50*, 83-98.
 https://doi.org/10.1016/j.gloplacha.2005.07.005
- Hughes P.D., Woodward, J.C., Gibbard, P.L. (2006d). The last glaciers of Greece. Zeitscrift fuer
 Geomorphologie 50, 37-46.
- Hughes, P.D., Woodward, J.C., van Calsteren, P.C., Thomas, L.E., Adamson, K.R. (2010).
 Pleistocene ice caps on the coastal mountains of the Adriatic Sea: palaeoclimatic and wider

- 925 palaeoenvironmental implications. *Quaternary Science Reviews* 29, 3690–3708.
 926 https://doi.org/10.1016/j.quascirev.2010.06.032
- Hughes, P.D., Woodward, J.C., van Calsteren, P.C., Thomas, L.E. (2011). The glacial history of the
 Dinaric Alps, Montenegro. *Quaternary Science Reviews* 30, 3393–3412.
 https://doi.org/10.1016/j.quascirev.2011.08.016
- IGME (Institute of Geology and Mineral Exploration) (1959) 1:50,000 Geological map of Greece.
 Metsovon Sheet. Institute of Geological and Mineral Exploration, Athens.
- Ivy-Ochs, S. and Kober, F. (2008). Surface exposure dating with cosmogenic nuclides. E&G
 Quaternary Science Journal 57, 179–209. https://doi.org/10.3285/eg.57.1-2.7
- Ivy-Ochs, S. and Briner, J. (2014). Dating disappearing ice with cosmogenic nuclides. *Elements 10*, 351–356. https://doi.org/10.2113/gselements.10.5.351
- Ivy-Ochs, S., Kerschner, H., Kubik, P.W., Schlüchter, C. (2006a). Glacier response in the European
 Alps to Heinrich Event 1 cooling: the Gschnitz stadial. *Journal of Quaternary Science 21*, 115–130. https://doi.org/10.1002/jqs.955
- Ivy-Ochs, S., Kerschner, H., Reuther, A., Maisch, M., Sailer, R., Schaefer, J., Kubik, P.W., Synal, H.A., Schlüchter, C. (2006b). The timing of glacier advances in the northern European Alps based on surface exposure dating with cosmogenic ¹⁰Be, ²⁶Al, ³⁶Cl, and ²¹Ne. IN: Alonso-Zarza, A.M.,
- 942Tanner, L.H. (Eds.). In Situ-Produced Cosmogenic Nuclides and Quantification of Geological943Processes.GeologicalSocietyofAmerica,SpecialPaper415.944https://doi.org/10.1130/2006.2415(04)
- 945 Ivy-Ochs, S., Kerschner, H., Schlüchter, C. (2007). Cosmogenic nuclides and the dating of Lateglacial
 946 and Early Holocene glacier variations: The Alpine perspective. *Quaternary International 164-165*,
 947 53-63. https://doi.org/10.1016/j.quaint.2006.12.008
- Jones, G. and Robertson, A.H.F. (1991). Tectono-stratigraphy and evolution of the Mezozoic Pindus
 ophiolite and related units, northwestern Greece. *Journal of the Geological Society, London 148*,
 267–288. https://doi.org/10.1144/gsjgs.148.2.0267
- Katsoulakos, N.M. and Kaliampakos, D.C. (2014). What is the impact of altitude on energy demand?
 A step towards developing specialized energy policy for mountainous areas. *Energy Policy 71*, 130-138. https://doi.org/10.1016/j.enpol.2014.04.003
- Kelemen, P., Kikawa, E., Miller, J., Abe, N., Bach, W., Carlson, R.L., Casey, J.F., Chambers, L.M.,
 Cheadle, M., Cipriani, A., Dick, H.J.B., Faul, U., Garces, M., Garrido, C., Gee, J.S., Godard, M.,
 Griffin, D.W., Harvey, J., Ildefonse, B., Iturrino, G.J., Josef, J., Meurer, W.P., Paulick, H., Rosner,
- 957 M., Schroeder, T., Seyler, M., Takazawa, E. (2004). Site 1268. In Kelemen, P.B., Kikawa, E.,
- Miller, D.J., et al., Proc. ODP, Init. Repts., 209: College Station, TX (Ocean Drilling Program), 1–
 171. doi:10.2973/odp.proc.ir.209.103.2004
- Kelemen, P., Matter, J., Streit, E., Rudge, J., Curry, W.B., Blusztajn, J. (2011). Rates and Mechanisms
 of Mineral Carbonation in Peridotite: Natural Processes and Recipes for Enhanced, in situ CO₂
 Capture and Storage. *Annual Review of Earth and Planetary Sciences 39*, 545-576.
 https://doi.org/10.1146/annurev-earth-092010-152509
- King, G. and Bailey, G. (1985). The palaeoenvironment of some archaeological sites in Greece: the
 influence of accumulated uplift in a seismically active region. *Proceedings of the Prehistoric Society 51*, 273–282. https://doi.org/10.1017/S0079497X0000712X
- Köse, O., Sarıkaya, M.A., Çiner, A., Candaş, A. (2019). Late Quaternary glaciations and cosmogenic
 36Cl geochronology of Mount Dedegöl, south-west Turkey. *Journal of Quaternary Science 34*,
 51-63. https://doi.org/10.1002/jqs.3080
- Leontaritis, A.D. (2021). The Late Quaternary Glacial History of Greece. PhD thesis, Harokopio
 University of Athens, Greece. <u>https://doi.org/10.13140/RG.2.2.15282.02240</u>

- P72 Leontaritis, A.D., Kouli, K. & Pavlopoulos, K. (2020). The glacial history of Greece: a
 P73 comprehensive review. *Mediterranean Geoscience Reviews* 2, 65–90.
 P74 https://doi.org/10.1007/s42990-020-00021-w
- Lewin, J., Macklin, M. G., Woodward, J.C. (1991). Late Quaternary fluvial sedimentation in the
 Voidomatis Basin, Epirus, northwest Greece. *Quaternary Research* 35, 103–115.
 https://doi.org/10.1016/0033-5894(91)90098-P
- Li, Y. (2018). Determining topographic shielding from digital elevation models for cosmogenic
 nuclide analysis: a GIS model for discrete sample sites. *Journal of Mountain Science 15*, 939–947.
 https://doi.org/10.1007/s11629-018-4895-4
- Lifton, N., Sato, T., Dunai, T.J. (2014). Scaling in situ cosmogenic nuclide production rates using
 analytical approximations to atmospheric cosmic-ray fluxes. *Earth and Planetary Science Letters* 386, 149-160. https://doi.org/10.1016/j.epsl.2013.10.052
- Louis, H. (1926). Glazialmorphologishche Beobachtungen im albanischen Epirus. Zeitschrift der
 Gesellschaft für Erdkunde 1926, 398–409.
- Lowe, J.J. and Walker, M.J.C. (1997). *Reconstructing Quaternary environments*. London: Longman,
 pp. 446.
- Lukas, S. (2006). Morphostratigraphic principles in glacier reconstruction a perspective from the
 British Younger Dryas. *Progress in Physical Geography 30*, 719–736.
 https://doi.org/10.1177/0309133306071955
- Macklin, M.G. and Woodward, J.C. (2009). Rivers and environmental change. In: Woodward, J.C.
 (Ed.). *The Physical Geography of the Mediterranean*. Oxford: Oxford University Press, pp. 319-252.
- Macklin, M.G., Lewin, J., Woodward, J.C. (1997). Quaternary river sedimentary sequences of the
 Voidomatis basin. IN: Bailey, G.N. (Ed.), *Klithi: Palaeolithic Settlement and Quaternary Landscapes in Northwest Greece* (pp. 347-359). Cambridge: McDonald Institute.
- Marrero, S.M., Phillips, F.M., Caffee, M.W., Gosse, J.C. (2016a). CRONUS-Earth cosmogenic ³⁶Cl
 calibration. *Quaternary Geochronology 31*, 199-219. https://doi.org/10.1016/j.quageo.2015.10.002
- Marrero, S.M., Phillips, F.M., Borchers, B., Lifton, N., Aumer, R., Balco, G. (2016b). Cosmogenic
 nuclide systematics and the CRONUScalc program. *Quaternary Geochronology 31*, 160-187.
 https://doi.org/10.1016/j.quageo.2015.09.005.
- Marrero, S.M., Phillips, F.M., Caffee, M.W., Gosse, J.C. (2021). Corrigendum to 'CRONUS-Earth cosmogenic ³⁶Cl calibration [Quaternary Geochronology 31 (2016) 199–219]'. *Quaternary Geochronology 61*, 101130. https://doi.org/10.1016/j.quageo.2020.101130
- Masarik, J. and Wieler, R., 2003. Production rates of cosmogenic nuclides in boulders. *Earth and Planetary Science Letters*, 216, 201-208. https://doi.org/10.1016/S0012-821X(03)00476-X
- Matthews, J., Wilson, P., Mourne, R. (2017) Landform transitions from pronival ramparts to
 moraines and rock glaciers: a case study from the Smørbotn cirque, Romsdalsalpane, southern
 Norway, *Geografiska Annaler: Series A, Physical Geography 99*, 15-37.
 https://doi.org/10.1080/04353676.2016.1256582
- McNeill, L.C. and Collier, R.E.L. (2004). Uplift and slip rates of the eastern Eliki fault segment, Gulf
 of Corinth, Greece, inferred from Holocene and Pleistocene terraces 1. *Journal of the Geological Society London 161*, 81–92. http://doi.org/10.1144/0016-764903-029
- Mistardis, G. (1935). *Geomorphological research in northeastern Epirus* (In Greek). Athens, Greece:
 Hellenic Geographical Society
- Moore, A.K. and Granger, D.E. (2019). Calibration of the production rate of cosmogenic ³⁶Cl from
 Fe. *Quaternary Geochronology 51*, 87-98. https://doi.org/10.1016/j.quageo.2019.02.002
- 1018 Niculescu, C. (1915). Sur les traces de glaciation dans le massif Smolica chaine du Pinde meridional.
- 1019 Bulletin de la Section Scientifique de l'Academie Roumaine 3, 146–151.

- Oerlemans, J. (2005). Extracting a climate signal from 169 glacier records. *Science 308*, 675–677.
 https://doi.org/10.1126/science.1107046
- 1022 Ohmura A. and Boetcher, M. (2018). Climate on the equilibrium line altitudes of glaciers: Theoretical
 1023 background behind Ahlmann's P/T diagram. *Journal of Glaciology* 64, 489-505.
- 1024 Oliva, M., Palacios, D., Fernández-Fernández, J. M., Rodríguez-Rodríguez, L., Garcia Ruiz, J-M.,
 1025 Andrés, N., Carrasco, R. M., Pedrazza, J., Perez Alberti, A., Valcarel, M., Hughes, P.D. (2019).
 1026 Late Quaternary glacial phases in the Iberian Peninsula. *Earth Science Reviews 192*, 564-600.
 1027 https://doi.org/10.1016/j.earscirev.2019.03.015
- 1028 Osmaston, H.A. (2005). Estimates of glacier equilibrium line altitudes by the Area×Altitude,
 1029 theArea×Altitude Balance Ratio and the Area×Altitude Balance Index methods and their
 1030 validation. *Quaternary International 138–139*, 22–31. <u>https://doi.org/10.1016/j.quaint.2005.02.004</u>
- 1031 Owen, L. A., Finkel, R. C., Caffee, M. W. (2002). A note on the extent of glaciation throughout the
 1032 Himalaya during the global Last Glacial Maximum. *Quaternary Science Reviews 21*, 147–157.
 1033 https://doi.org/10.1016/S0277-3791(01)00104-4
- Palacios, D., Gomez-Ortiz, A., Andres, N., Salvador, F., Oliva, M., (2016). Timing and ne
 geomorphologic evidence of the Last Deglaciation stages in Sierra Nevada (southern Spain).
 Quaternary Science Reviews 150, 110–129. https://doi.org/10.1016/j.quascirev.2016.08.012
- Palmentola, G., Boenzi, F., Mastronuzzi, G., Tromba, F. (1990). Osservazioni sulle trace glaciali del
 M. Timfi, Catena del Pindo (Grecia). Geografia Fisica e Dinamica Quaternaria 13, 165–170.
- Papada, L. and Kaliampakos, D. (2016). Developing the energy profile of mountainous areas. *Energy* 1040 107, 205-214. <u>https://doi.org/10.1016/j.energy.2016.04.011</u>
- Pellitero, R., Rea, B.,R., Spagnolo, M., Bakke, J., Hughes, P., Ivy-Ochs, S., Lukas, S., Ribolini, A.
 (2015). A GIS tool for automatic calculation of glacier equilibrium-line altitudes. *Computer & Geosciences* 82, 55–62. https://doi.org/10.1016/j.cageo.2015.05.005
- Pellitero, R., Rea, B.,R., Spagnolo, M., Bakke, J., Ivy-Ochs, S., Frew, C. R., Hughes, P., Ribolini, A.,
 Lukas, S., Renssen, H., 2016. GlaRe a GIS tool to reconstruct the 3D surface of palaeoglaciers. *Computer & Geosciences 94*, 77-85. https://doi.org/10.1016/j.cageo.2016.06.008
- Pelletier, L., Vils, F., Kalt, A., Gméling, K. (2008). Li, B and Be Contents of Harzburgites from the
 Dramala Complex (Pindos Ophiolite, Greece): Evidence for a MOR-type Mantle in a Suprasubduction Zone Environment. *Journal of Petrology* 49, 2043–2080.
 https://doi.org/10.1093/petrology/egn057
- Phillips, F., Argento, D., Balco, G., Caffee, M., Clem, J., Dunai, T., Finkel, R., Goehring, B., Gosse,
 J., Hudson, A., Jull, A., Kelly, M., Kurz, M., Lal, D., Lifton, N., Marrero, S.M., Nishiizumi, K.,
 Reedy, R.C., Schaefer, J.M., Stone, J., Swanson, T., Zreda, M. (2016). The CRONUS-Earth
- 1054 Project: A synthesis. *Quaternary Geochronology*, *31*, 119-154.
- 1055 https://doi.org/10.1016/j.quageo.2015.09.006
- Phillips, F.M., Stone, W.D., Fabryka-Martin, J. (2001). An improved approach to calculating lowenergy cosmic-ray neutron fluxes near the land/atmosphere interface, *Chemical Geology 175*, 689–
 701. https://doi.org/10.1006/qres.2001.2278Pope, R.J., Hughes, P.D., Skourtsos, E. (2017). Glacial
 history of Mount Chelmos, Peloponnesus, Greece. IN: Hughes, P.D. and Woodward, J.C. (Eds.), *Quaternary Glaciation in the Mediterranean Mountains*. London: Geological Society of London
 Special Publications 433, pp. 211-236. https://doi.org/10.1144/SP433.11
- Rasmussen, S.O., Andersen, K.K., Svensson, A.M., Steffensen, J.P., Vinther, B.M., Clausen, H.B.,
 Siggaard-Andersen, M.-L., Johnsen, S.J., Larsen, L.B., Dahl- Jensen, D., Bigler, M.,
- 1064 Roethlisberger, R., Fischer, H., Goto-Azuma, K., Hansson, K.J., M.E., Ruth, U. (2006). A new
- 1065 Greenland ice core chronology for the last glacial termination. *Journal of Geophysical Research*
- 1066 *111 (D06102)*, 1-16. https://doi.org/10.1029/2005JD006079

- 1067 Rasmussen, S.O., Bigler, M., Blockley, S. P., Blunier, T., Buchardt, S.L., Clausen, H. B., Cvijanovic,
 1068 I., Dahl-Jensen, D., Johnsen, S.J., Fischer, H., Gkinis, V., Guillevic, M., Hoek, W.Z., Lowe, J.J.,
- 1069 Pedro, J.B., Popp, T., Seierstad, I.K., Steffensen, J.P., Svensson, A.M., Vallelonga, P., Vinther,
- 1070 B.M., Walker, M.J.C., Wheatley, J.J., Winstrup, M. (2014). A stratigraphic framework for abrupt
- 1071 climatic changes during the Last Glacial period based on three synchronized Greenland ice-core
- records: refining and extending the INTIMATE event stratigraphy. *Quaternary Science Reviews 106*, 14-28. https://doi.org/10.1016/j.quascirev.2014.09.007
- 1074 Rea, B.R. (2009). Defining modern day Area–Altitude Balance Ratios (AABRs) and their use in
 1075 glacier–climate reconstructions. *Quaternary Science Reviews* 28, 237–248.
 1076 https://doi.org/10.1016/j.quascirev.2008.10.011
- 1077Richards, B.W.M., Benn, D.I., Owen, L.A., Rhodes, E.J. and Spencer, J.Q.G. (2000). Timing of late1078Quaternary glaciations south of Mount Everest in the Khmubu Himal, Nepal. Geological Society1079ofAmerica10790fAmerica10807606(2000)112<1621:TOLQGS>2.0.CO;2
- 1081 Robertson, A. H. F. (2002). Overview of the genesis and emplacement of Mesozoic ophiolites in the
 1082 Eastern Mediterranean Tethyan region. *Lithos 65*, 1–67. https://doi.org/10.1016/S00241083 4937(02)00160-3
- Rodriguez-Rodriguez, L., Jimenez-Sanchez, M., Dominguez-Cuesta, M.J., Rico, M.T., ValeroGarces, B.L. (2011). Last deglaciation in northwestern Spain: New chronological and
 geomorphologic evidence from the Sanabria region. *Geomorphology 135*, 48–65.
 https://doi.org/10.1016/j.geomorph.2011.07.025
- Sanchez Goñi, M.F., Harrison, S.P. (2010). Millennial-scale climate variability and vegetation
 changes during the Last Glacial: concepts and terminology. *Quaternay Science Reviews 29*, 2823 2827. https://doi.org/10.1016/j.quascirev.2009.11.014
- Sarıkaya, M. A., Zreda, M., Çiner, A., Zweck, C. (2008). Cold and wet Last Glacial Maximum on
 Mount Sandıras, SW Turkey, inferred from cosmogenic dating and glacier modeling. *Quaternary Science Reviews* 27, 769-780. https://doi.org/10.1016/j.quascirev.2008.01.002
- Sarıkaya, M.A., Ciner, A., Haybat, H., Zreda, M. (2014). An early advance of glaciers on Mount
 Akdag^{*}, SW Turkey, before the global Last Glacial Maximum; insights from cosmogenic nuclides
 and glacier modelling. *Quaternary Science Reviews* 88, 96-109.
 https://doi.org/10.1016/j.quascirev.2014.01.016
- Sarıkaya, M.A., Stepišnik, U., Žebre, M., Çiner, A., Yıldırım, C., Vlahović, I., Tomljenović, B.,
 Matoš, B., Wilcken, K.M. (2020). Last glacial maximum deglaciation of the Southern Velebit Mt.
 (Croatia): insights from cosmogenic ³⁶Cl dating of Rujanska Kosa. *Mediterranean Geoscience Reviews 2*, 53–64. https://doi.org/10.1007/s42990-020-00030-9
- Schimmelpfennig, I., Benedetti, L., Finkel, R., Pik, R., Blard, P. H., Bourles, D., Burnard, P.,
 Williams, A. (2009). Sources of in-situ 36Cl in basaltic rocks. Implications for calibration of
 production rates. Quaternary Geochronology 4, 441–461.
 https://doi.org/10.1016/j.quageo.2009.06.003
- Schimmelpfennig, I., Benedetti, L., Garreta, V., Pik, R., Blard, P-H., Burnard, P., Bourles, D., Finkel,
 R., Ammon, K., Dunai, T. (2011). Calibration of cosmogenic 36Cl production rates from Ca and K
 spallation in lava flows from Mt. Etna (38o, Italy) and Payun Matru (36 o S, Argentina).
 Geochimica et Cosmochimica Acta 75, 2611-2632. https://doi.org/10.1016/j.gca.2011.02.013
- Sestini, A. (1933). Tracce glaciali sul Pindo epirota. *Bollettino della Reale Societa* Geografica *Italiano 10*, 136–156.
- Shakun, J.D., Clark, P.U., He, F., Lifton, N.A., Liu, Z., Otto-Bliesner, B.L. (2015). Regional and
 global forcing of glacier retreat during the last deglaciation. *Nature Communications* 6, 8059.
 https://doi.org/10.1038/ncomms9059

- Sharma, P., Kubik, P.W., Fehn, U., Gove, H.E., Nishiizumi, K., Elmore, D., (1990). Development of
 ³⁶Cl standards for AMS. *Nuclear Instruments and Methods in Physics Research Section B: Beam Interactions with Materials and Atoms 52*, 410-415. https://doi.org/10.1016/0168-583X(90)90447 3
- 1119 Styllas M.N., Schimmelpfennig, I., Benedetti, L., Ghilardi, M., Aumaître, G., Bourlès, D.,
- Keddadouche, K. (2018). Late-glacial and Holocene history of the northeast Mediterranean
 mountain glaciers New insights from in situ-produced ³⁶Cl-based cosmic ray exposure dating of
 paleo-glacier deposits on Mount Olympus, Greece. *Quaternary Science Reviews 193*, 244-265.
 https://doi.org/10.1016/j.quascirev.2018.06.020
- 1124 Svendsen, J. I., Alexanderson, H., Astakhov, V. I., Demidov, I., Dowdeswell, J. A., Funder, S., 1125 Gataullin, V., Henriksen, M., Hjort, Ch., Houmark-Nielsen, M., Hubberten, H. W., Ingo' lfsson, 1126 O., Jakobsson, M., Kjær, K. H., Larsen, E., Lokrantz, H., Lunkka, J. P., Lysa°, A., Mangerud, J., 1127 Matiouchkov, A., Murray, A. S., Moeller, P., Niessen, F., Nikolskava, O., Polyak, L., Saarnisto, M., Siegert, Ch., Siegert, M. J., Spielhagen, R. F., Stein, R. (2004). Late Quaternary ice sheet 1128 1129 history of northern Eurasia. Quaternary Science Reviews 23, 1229–1271. 1130 https://doi.org/10.1016/j.quascirev.2003.12.008
- Swanson, T.W. and Caffee, M.L. (2001). Determination of ³⁶Cl Production Rates Derived from the
 Well-Dated Deglaciation Surfaces of Whidbey and Fidalgo Islands, Washington. *Quaternary Research 56*, 366–382. https://doi.org/10.1006/qres.2001.2278
- Tzedakis, P.C., Lawson, I.T., Frogley, M.R., Hewitt, G.M., Preece, R.C. (2002). Buffered tree
 population changes in a Quaternary refugium: evolutionary implications. *Science* 297, 2044-47.
 https://doi.org/10.1126/science.1080630
- Tzedakis, P.C., McManus, J.F., Hooghiemstra, H., Oppo, D.W., Wijmstra, T.A. (2003). Comparison
 of changes in vegetation in northeast Greece with records of climate variability on orbital and
 suborbital frequencies over the last 450 000 years. *Earth and Planetary Sciece Letters 212*, 197<u>https://doi.org/10.1016/S0012-821X(03)00233-4</u>
- 1141 Vogiatzakis, I.N. (2012). Mediterranean Mountain Environments. Oxford: Wiley-Blackwell.
- Woodward, J.C. (2009). *The Physical Geography of the Mediterranean*. Oxford: Oxford UniversityPress.
- Woodward, J.C. and Hughes, P.D. (2011). Glaciation in Greece: A New Record of Cold Stage
 Environments in the Mediterranean. IN: Ehlers J., Gibbard, P.L., Hughes, P.D. (Eds.), *Quaternary glaciations Extent and chronology. A closer look.* (pp. 175-198). Amsterdam: Elsevier.
 https://doi.org/10.1016/B978-0-444-53447-7.00015-5
- 1148 Woodward, J.C., Macklin, M.G., Smith, G.R. (2004). Pleistocene glaciation in the mountains of
- 1149 Greece. IN: Ehlers J., Gibbard, P.L. (Eds.), *Quaternary glaciations extent and chronology. Part*
- 1150 *I: Europe*. Amsterdam: Elsevier, pp. 155-173. https://doi.org/10.1016/S1571-0866(04)80066-6